

June 2014 (Updated)

Athabasca and Area






Athabasca and Area C-1.1 **Community Overview** Wandering River Breynat **Analyzed** EDI = 331 858 Chisholm Plamondon Grassland Atmore Venice Hylo Flatbush Caslan 663 (44) Fawcett Lake 801 Perryvale Jarvie Larkspur 831 (661) Dapp Newbrook 661 661 Neerlandia Tawatinaw 776 827 Pibroch Abee

Where subcommunities exist, letters (A, B, C, etc.) identify subcommunities; numbers show the number of EDIs analyzed for each subcommunity.



Please note: Percentages tend to be more representative when they are based on larger numbers.



Additional Community Information

EDI Summary:

Number of EDIs available: 362

Number of EDIs used in analysis:331

% of special needs: 1.4%

Age at EDI completion and gender

	Age Groups —							
Gender	≤ 5yrs 2mos N (%)	5yrs 3mos - 5yrs 6mos N (%)	5yrs 7mos - 5yrs 10mos N (%)	> 5yrs 11mos N (%)	Total N (%)			
F	8 (2.4%)	55 (16.6%)	47 (14.2%)	34 (10.3%)	144 (43.5%)			
MS	23 (6.9%)	52 (15.7%)	62 (18.7%)	50 (15.1%)	187 (56.5%)			
FM	31 (9.4%)	107 (32.3%)	109 (32.9%)	84 (25.4%)	331 (100%)			

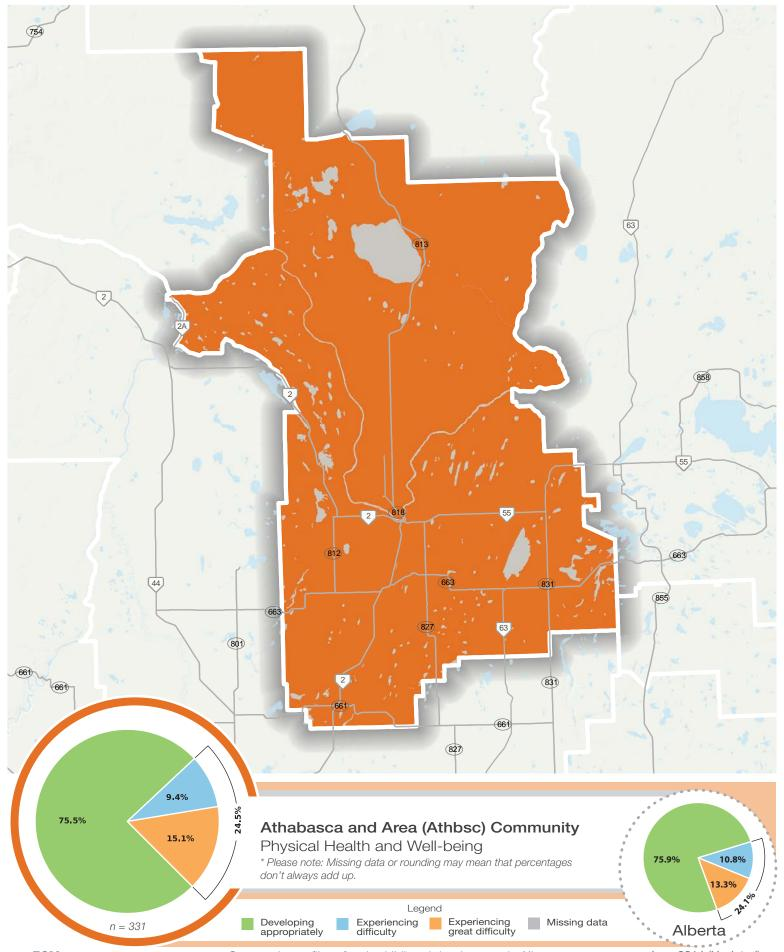
^{*} Please note: The total number of boys and girls in each category may not add up to an exact total because gender may not have been identifed in all questionnaires.

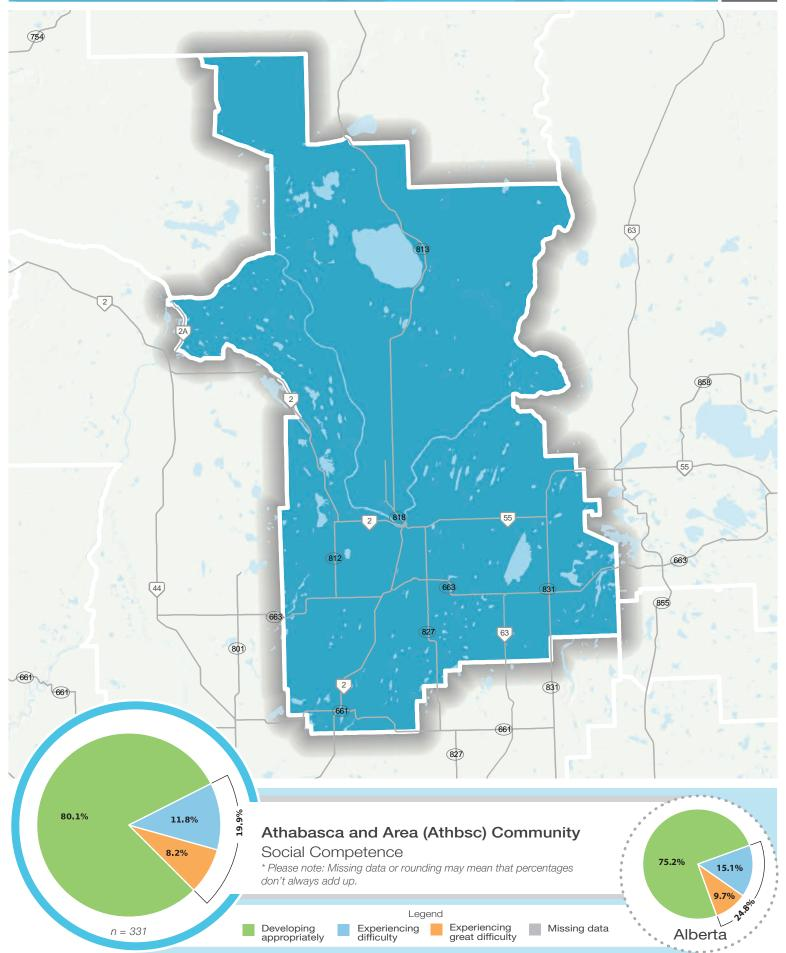
Athabasca and Area (Athbsc) Demographics

	Athbsc	Alberta		Athbsc	Alberta
Population	11,396	3,273,778	Unemployment rate	5.0%	4.4%
Children 0-4 years	575 (5.0%)	201,365 (6.2%)	Female labour force participation rate	50.4%	66.3%
Median income in 2005 of population 15 years and older	\$17,688.53	\$28,239.14	Percentage of residents with first language other than English/French	9.9%	16.8%
			Percentage of immigrants	5.2%	15.0%

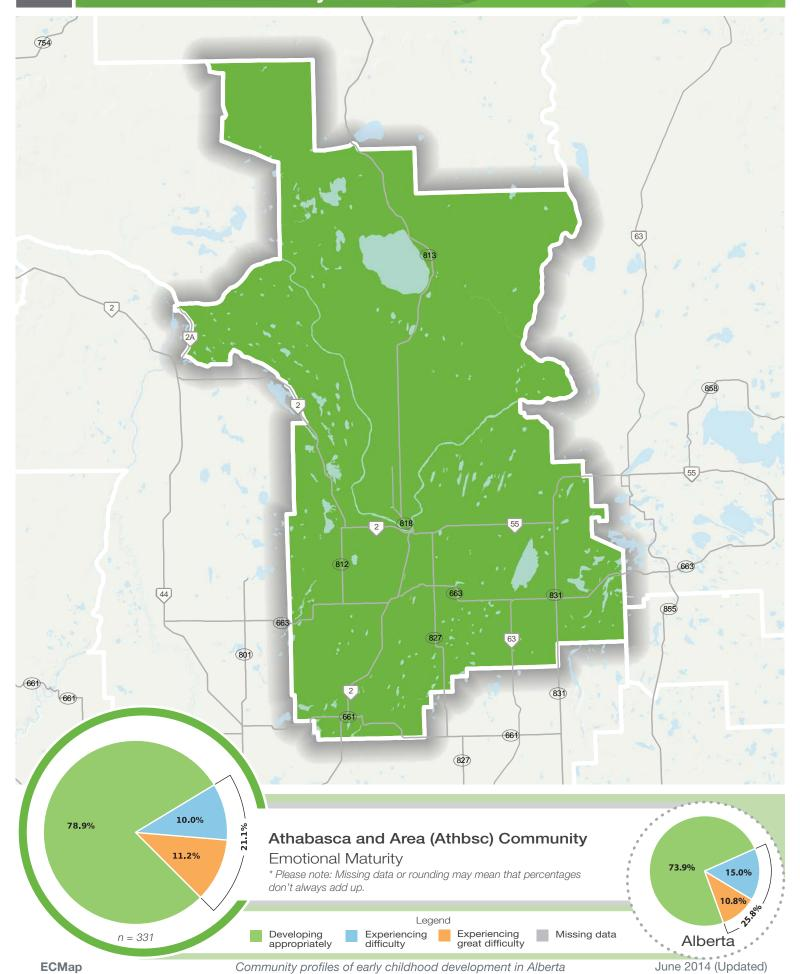
Based on Statistics Canada 2006 census data, which provides the most recent reliable provincewide data.

Athabasca and Area EDI - Physical Health and Well-being

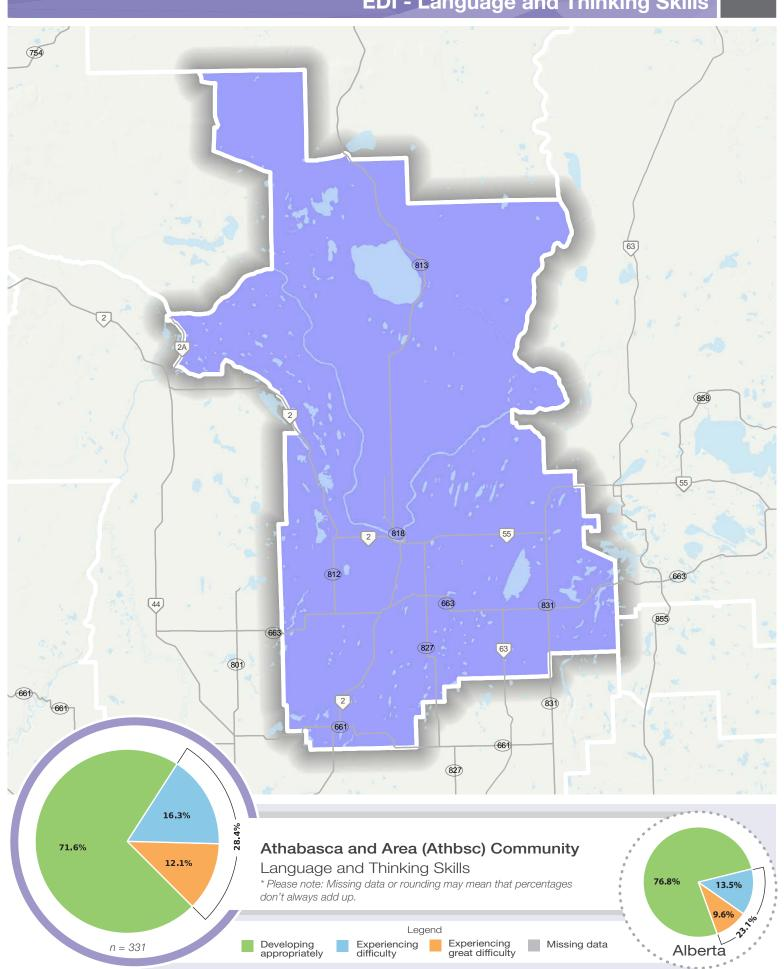




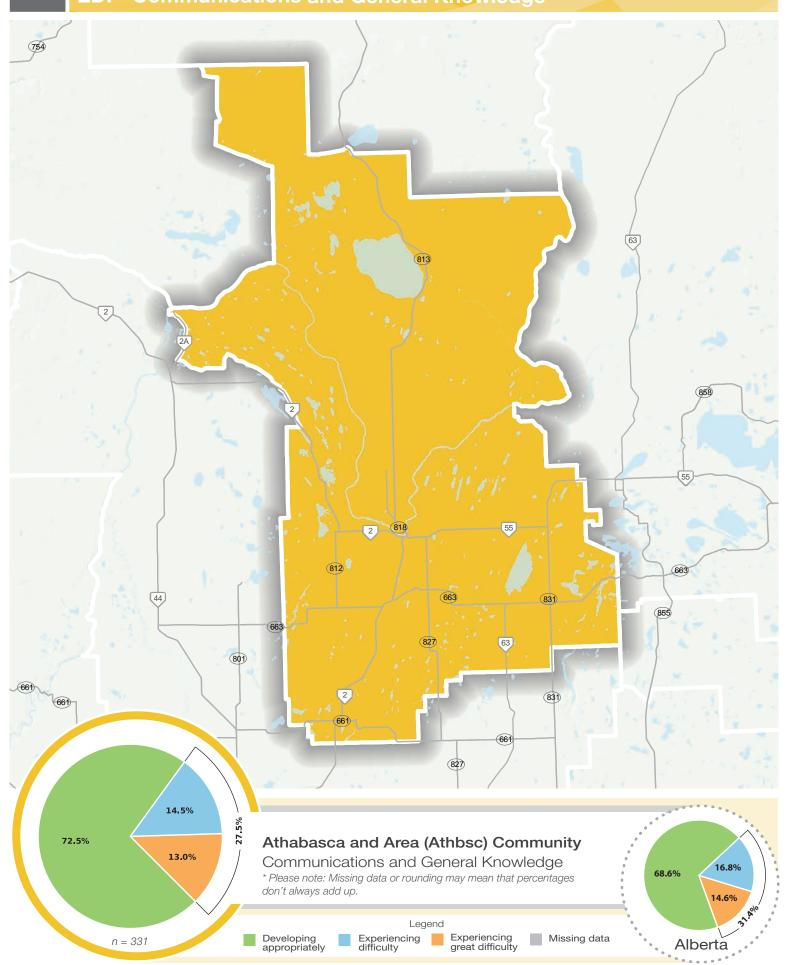
Athabasca and Area EDI - Emotional Maturity



Athabasca and Area EDI - Language and Thinking Skills

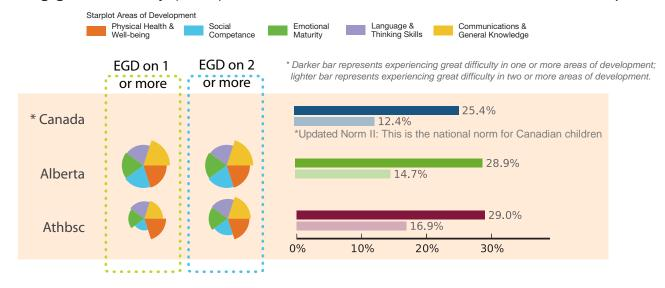


Athabasca and Area EDI - Communications and General Knowledge



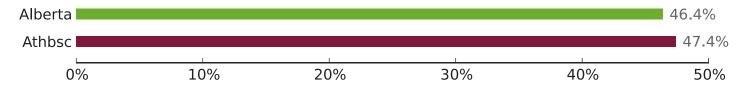
Athabasca and Area EDI - Experiencing Great Difficulty

Experiencing great difficulty (EGD) in one or more and two or more areas of development

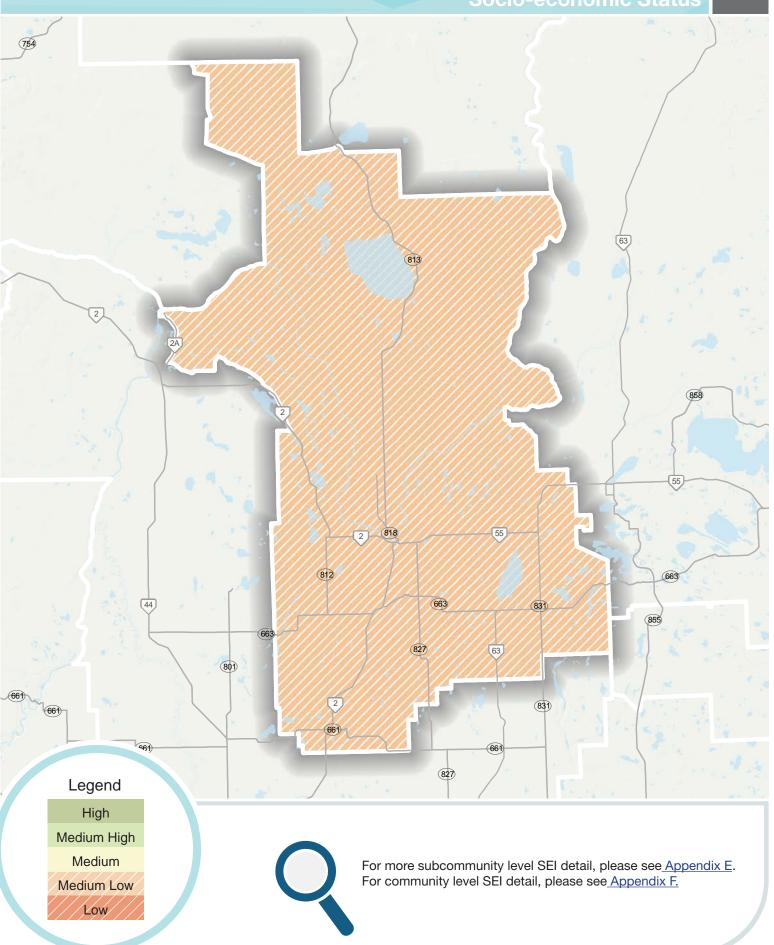


Developing appropriately in all areas of development

* Please note: Canadian norm not available.



Socio-economic Status



Athabasca and Area

Community Resources

Community resources summary

This is a list of the community resources accessed by the community both within and outside it's boundary as identified by coalitions using an ECMap template. Further research is being done on these resources.

of

resources

mapped	Resource type
24	Spiritual centre
12	Recreation centre or community centre
11	Schools
5	Library
5	Physician office only
5	Community hall or community league facility
5	Cultural/ethnic group organization or facility
3	Other medical practitioner office
3	Community health centre or public health centre
2	First Nations; Inuit and/or Métis organization
2	Hospital
2	Licensed day care centre
2	Other ECD parks; recreation; or community centre asset
2	Playschool/Preschool
1	Addiction services centre
1	Food support
1	Live performance space
1	Organizations providing services primarily for women
1	Child and Family Services Authority (CFSA)
1	Other early learning and care asset
1	Parent Link Centre
1	Park or trail
1	Child- or family-serving agency or organization
1	Disability organizations
93	Total

To see the community resource map for this community, please click here. This map can also be found on the report USB stick. Please refer to the README.pdf file on the report USB stick for more information.