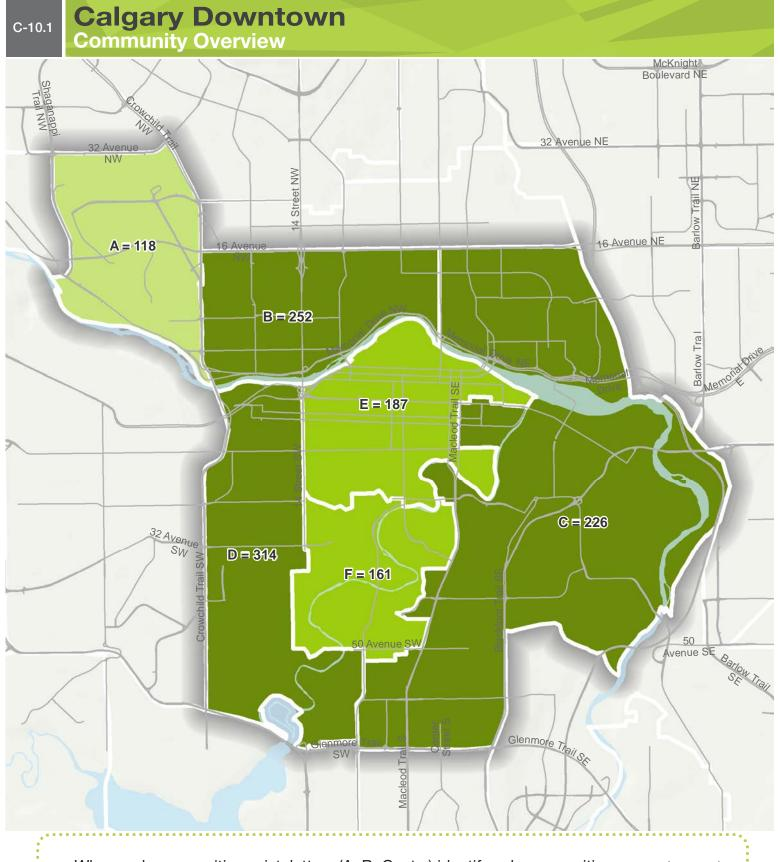


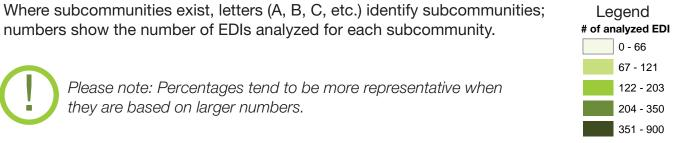
June 2014 (Updated)

Calgary Downtown









Calgary Downtown Additional Community Information

EDI Summary:

Number of EDIs available: 1,569

Number of EDIs used in analysis: 1,258

% of special needs: 1.8%

Age at EDI completion and gender

	Age Groups —						
Gender	≤ 5yrs 2mos N (%)	5yrs 3mos - 5yrs 6mos N (%)	5yrs 7mos - 5yrs 10mos N (%)	> 5yrs 11mos N (%)	Total N (%)		
F	88 (7.0%)	199 (15.8%)	218 (17.3%)	109 (8.7%)	614 (48.8%)		
MS	78 (6.2%)	196 (15.6%)	211 (16.8%)	159 (12.6%)	644 (51.2%)		
FM	166 (13.2%)	395 (31.4%)	429 (34.1%)	268 (21.3%)	1,258 (100%)		

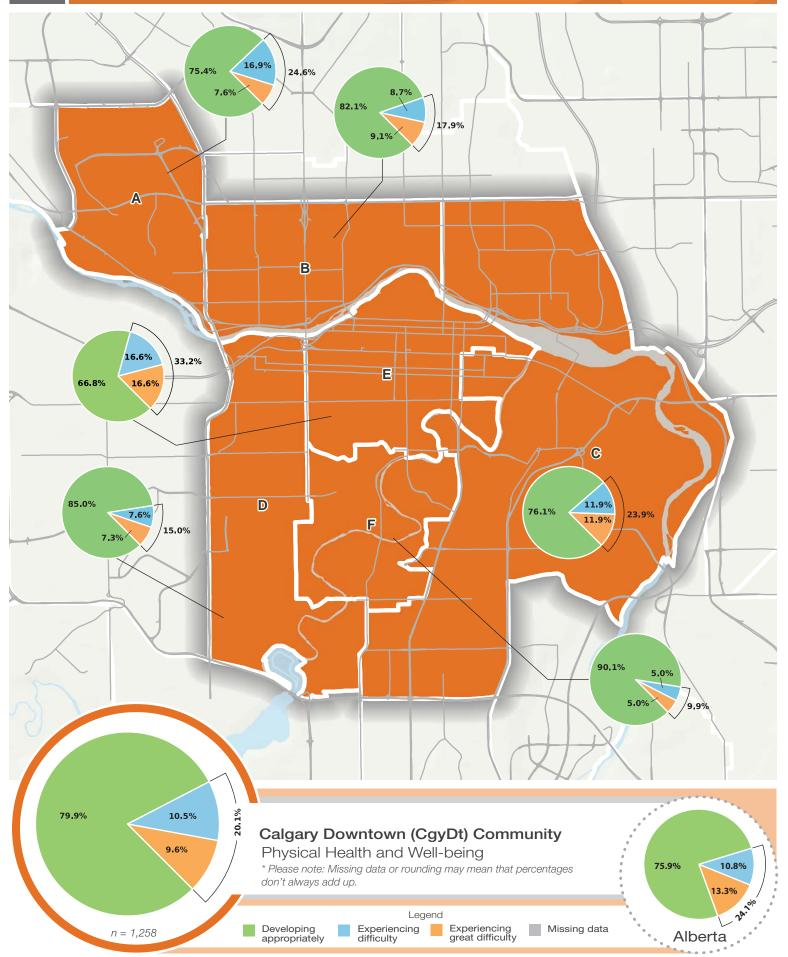
^{*} Please note: The total number of boys and girls in each category may not add up to an exact total because gender may not have been identifed in all questionnaires.

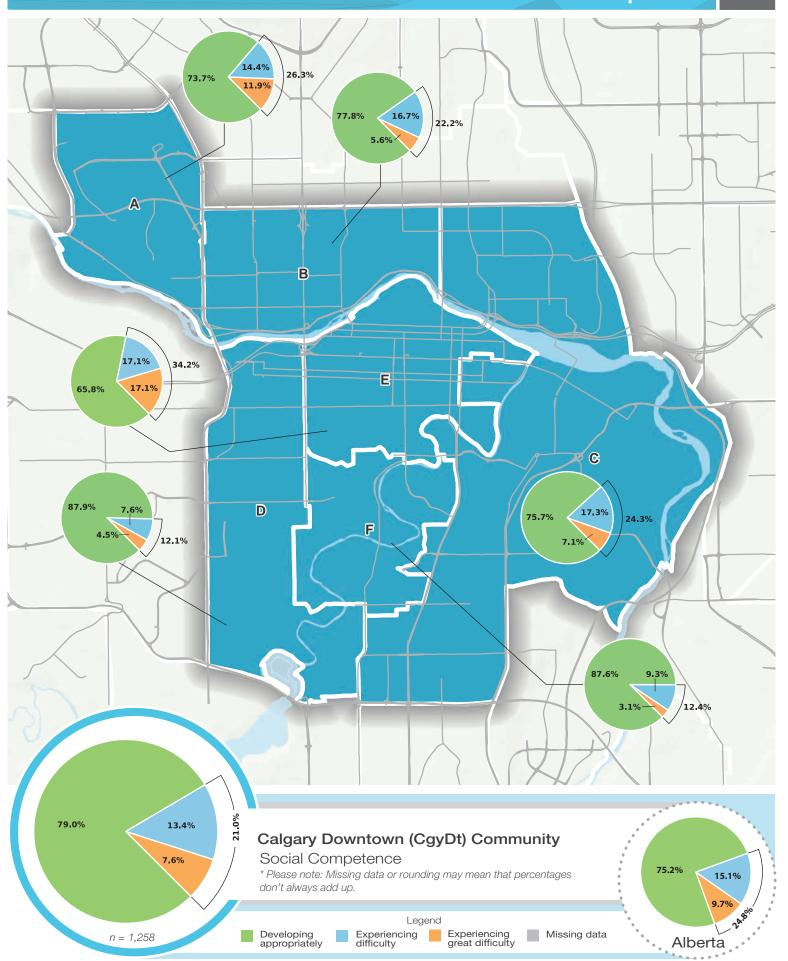
Calgary Downtown (CgyDt) Demographics

	CgyDt	Alberta		CgyDt	Alberta
Population	134,264	3,273,778	Unemployment rate	4.1%	4.4%
Children 0-4 years	5,385 (4.0%)	201,365 (6.2%)	Female labour force participation rate	70.8%	66.3%
Median income in 2005 of population 15 years and older	\$32,370.19	\$28,239.14	Percentage of residents with first language other than English/French	20.7%	16.8%
			Percentage of immigrants	22.5%	15.0%

Based on Statistics Canada 2006 census data, which provides the most recent reliable provincewide data.

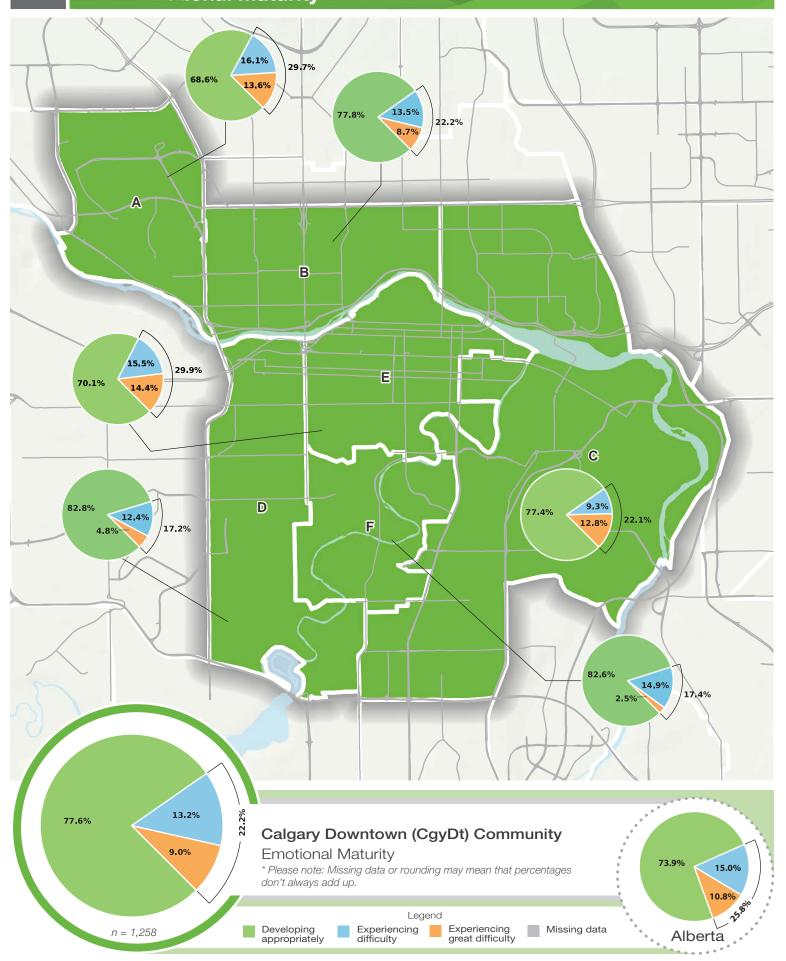
Calgary Downtown EDI - Physical Health and Well-being

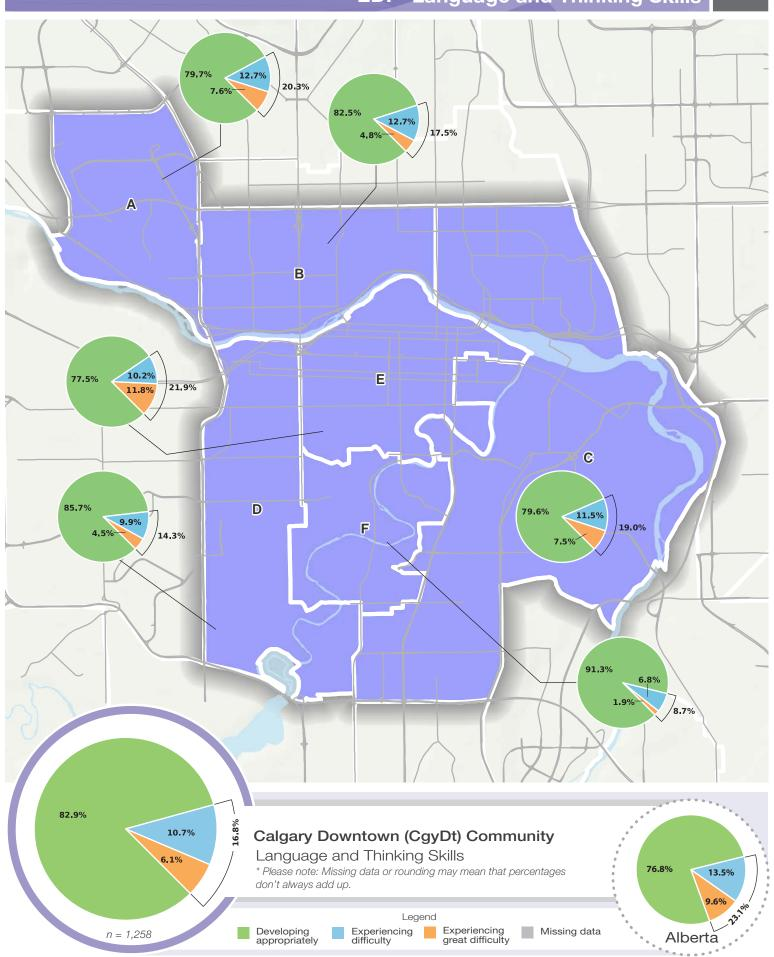




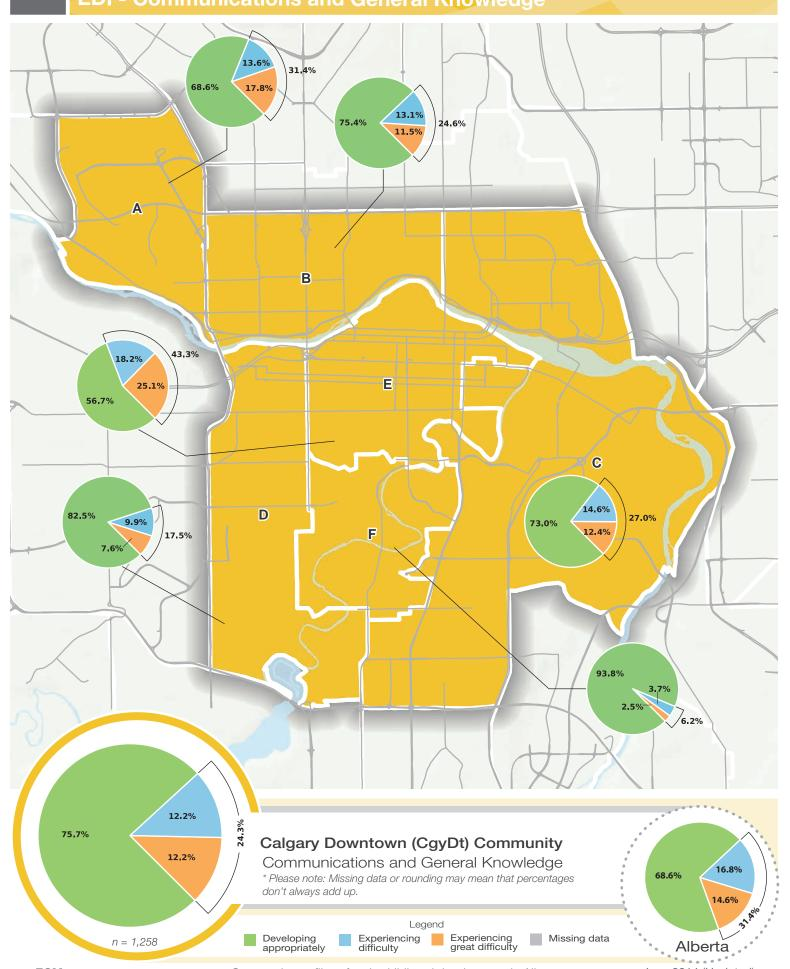
C-10.5

Calgary Downtown EDI - Emotional Maturity



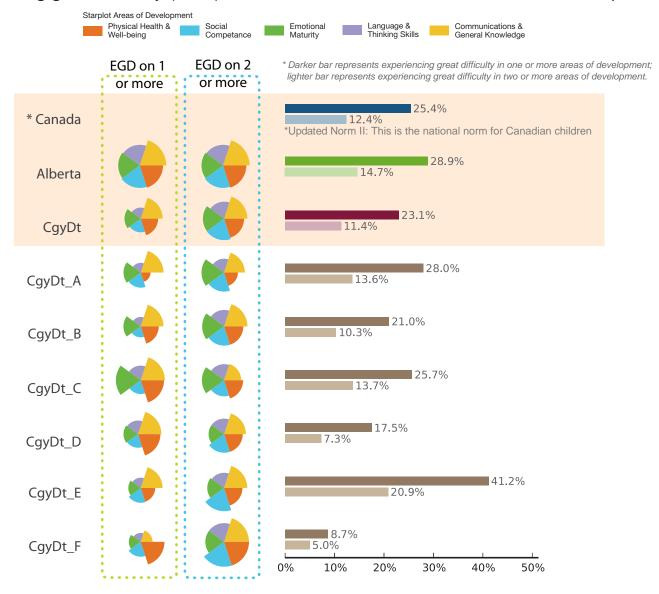


Calgary Downtown EDI - Communications and General Knowledge



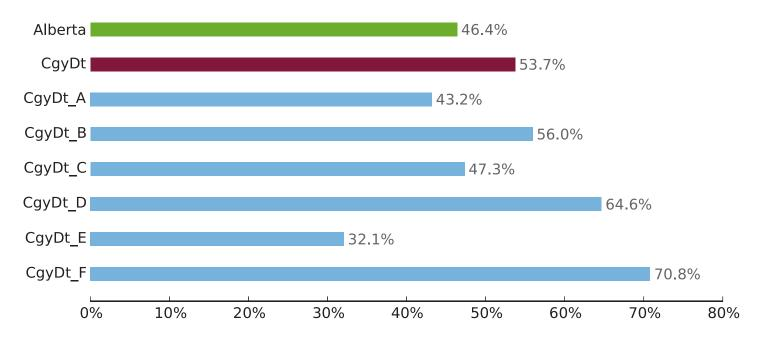
Calgary Downtown EDI - Experiencing Great Difficulty

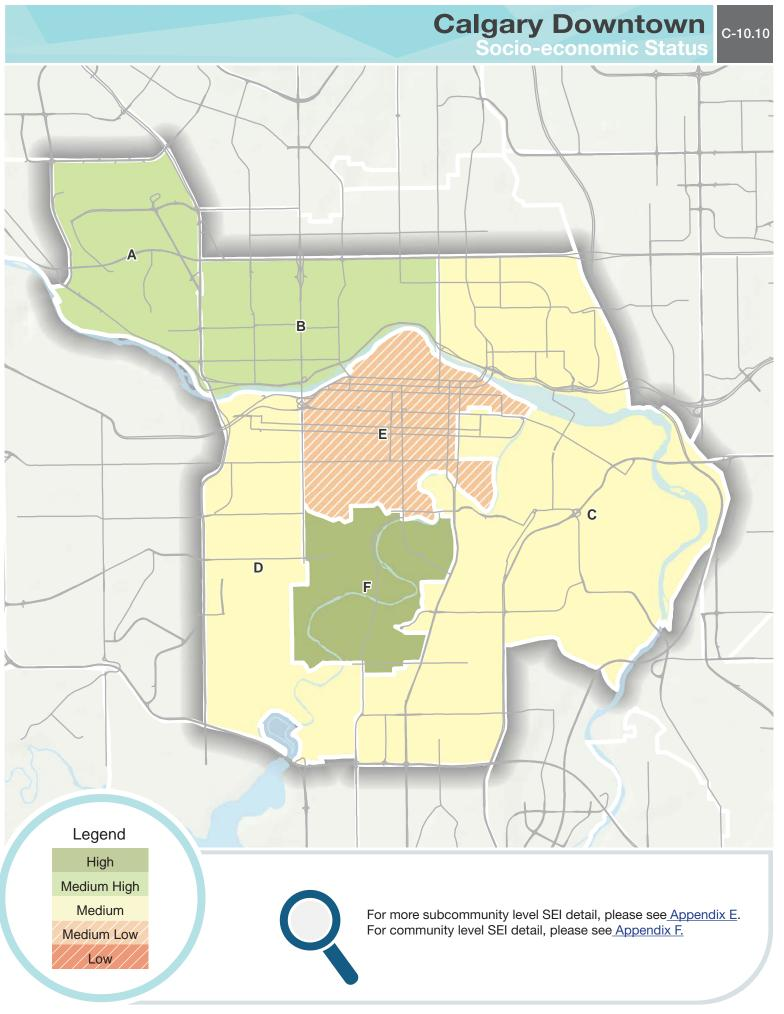
Experiencing great difficulty (EGD) in one or more and two or more areas of development



Developing appropriately in all areas of development

* Please note: Canadian norm not available.





Community resources summary

This is a list of the community resources accessed by the community both within and outside it's boundary as identified by coalitions using an ECMap template. Further research is being done on these resources.

of resources

mapped	Resource type

mapped	nesource type		
235	Other ECD parks; recreation; or community centre asset		
229	Park or trail		
108	Other early learning and care asset		
89	Playground		
79	Schools		
76	Other ECD asset		
29	Licensed day care centre		
27	Community hall or community league facility		
23	Playschool/Preschool		
20	Child- or family-serving agency or organization		
19	Food support		
15	Other ECD arts; music and culture asset		
9	Art gallery or museum		
9	Other ECD health asset		
9	Disability organizations		
8	Community health centre or public health centre		
7	Child and Family Services Authority (CFSA)		
6	Portable ECD arts; music and culture asset		
6	Cultural/ethnic group organization or facility		
5	Live performance space		
5	Other medical practitioner office		
4	Hospital		
3	Head Start/Pre-Kindergarten		
3	Organizations providing services primarily for women		
3	Other child- and family-serving asset		
3	Parent Link Centre		
3	Settlement agency or other immigrant/refugee/newcomer organizatio		
2	First Nations; Inuit and/or Métis organization		
2	Library		
2	Spiritual centre		
1	LGBTQ organization		
1	Other ECD religious or spiritual asset		
1	Other portable ECD asset		
1	Portable ECD parks; recreation or community centre asset		
1042	Total		
T	(1) - 1 - 1 - 1 - 1 - 1 - 1 - 1 - 1 - 1 -		

To see the community resource map for this community, please click here. This map can also be found on the report USB stick. Please refer to the README.pdf file on the report USB stick for more information.