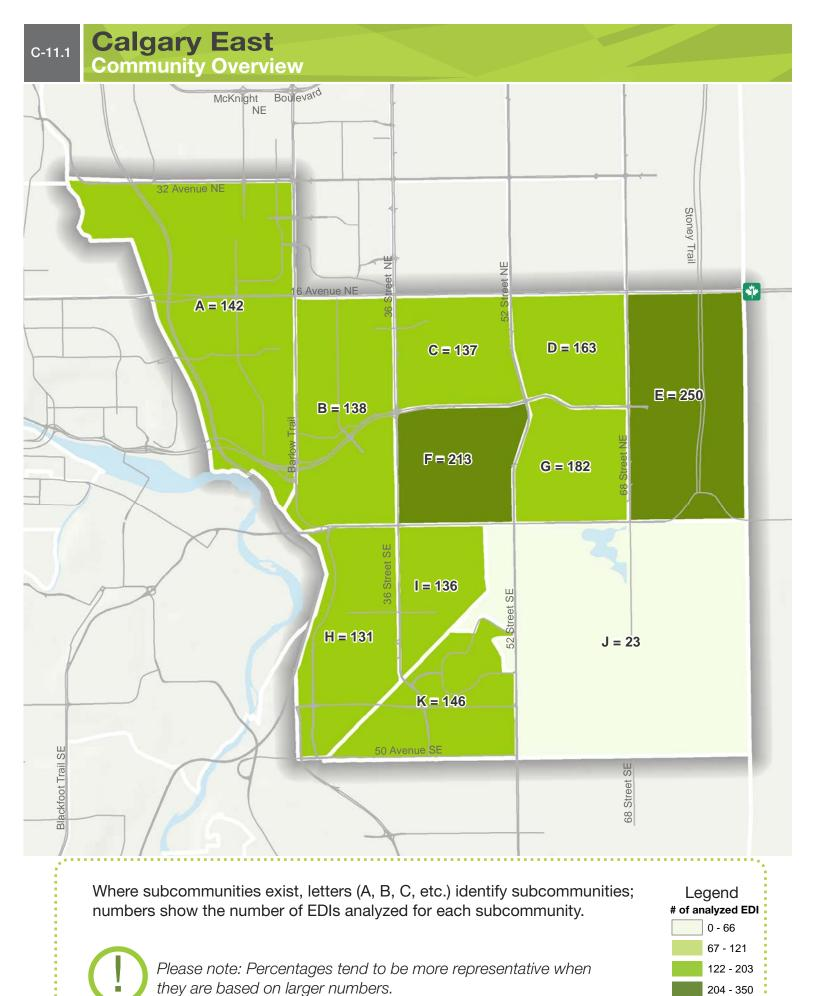


June 2014 (Updated)

# **Calgary East**







351 - 900

## **EDI Summary:**

Number of EDIs available: 2,238

Number of EDIs used in analysis: 1,661

% of special needs: 2.6%

### Age at EDI completion and gender

	Age Groups —						
Gender	≤ 5yrs 2mos N (%)	5yrs 3mos - 5yrs 6mos N (%)	5yrs 7mos - 5yrs 10mos N (%)	> 5yrs 11mos N (%)	Total N (%)		
F	184 (11.1%)	252 (15.2%)	263 (15.8%)	113 (6.8%)	812 (48.9%)		
MS	159 (9.6%)	265 (16.0%)	260 (15.7%)	165 (9.9%)	849 (51.1%)		
FM	343 (20.7%)	517 (31.1%)	523 (31.5%)	278 (16.7%)	1,661 (100%)		

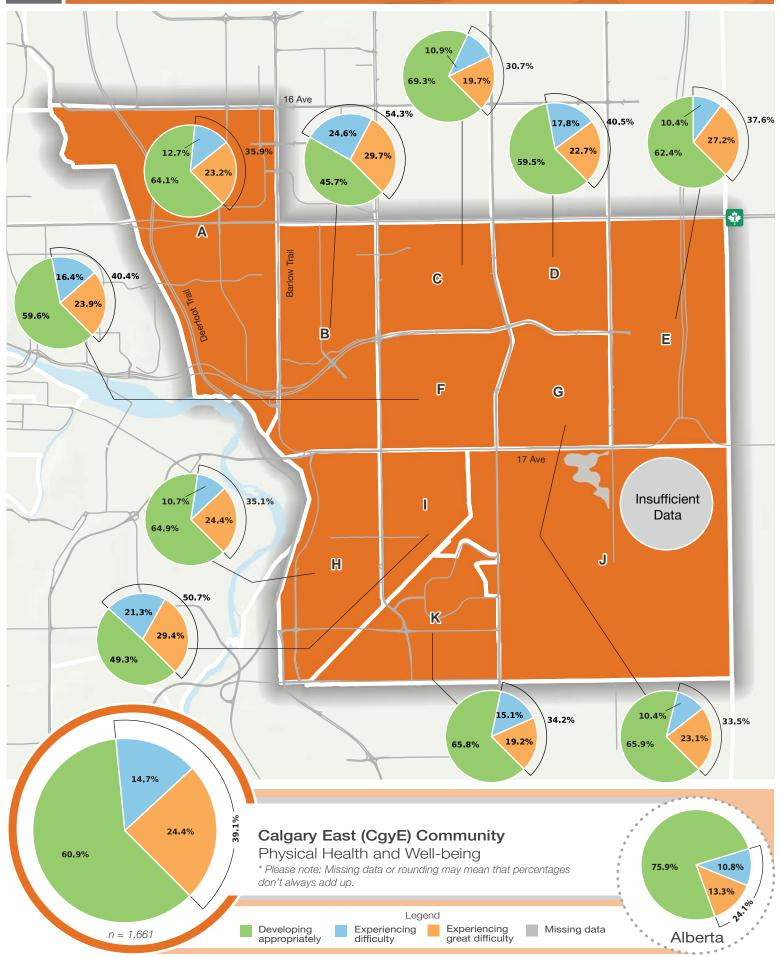
<sup>\*</sup> Please note: The total number of boys and girls in each category may not add up to an exact total because gender may not have been identifed in all questionnaires.

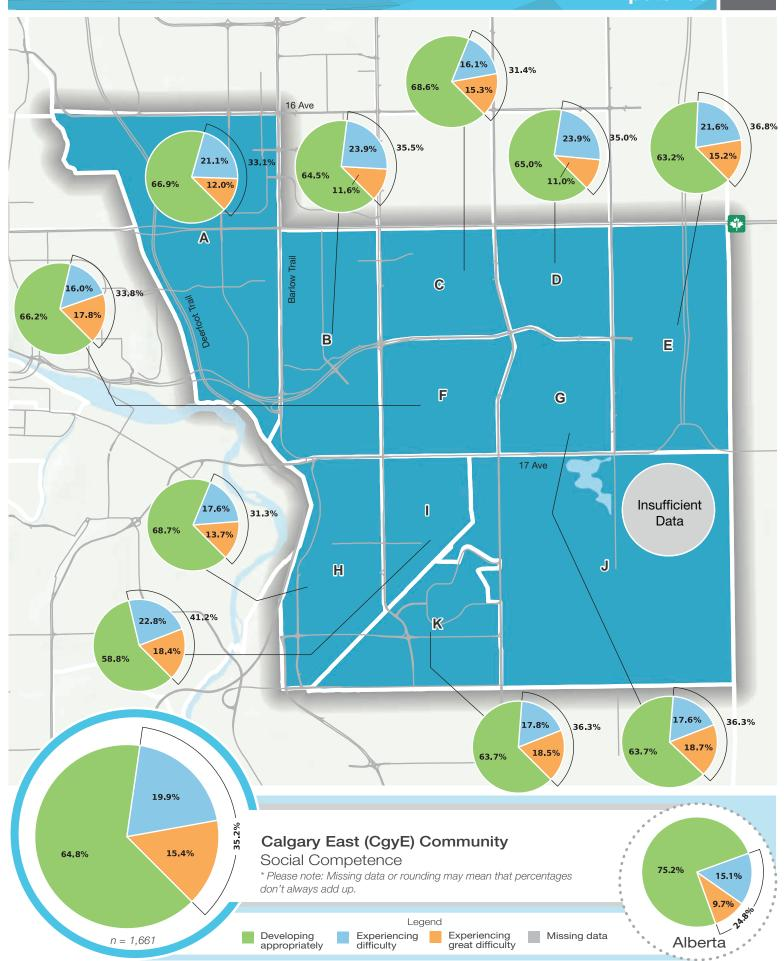
## Calgary East (CgyE) Demographics

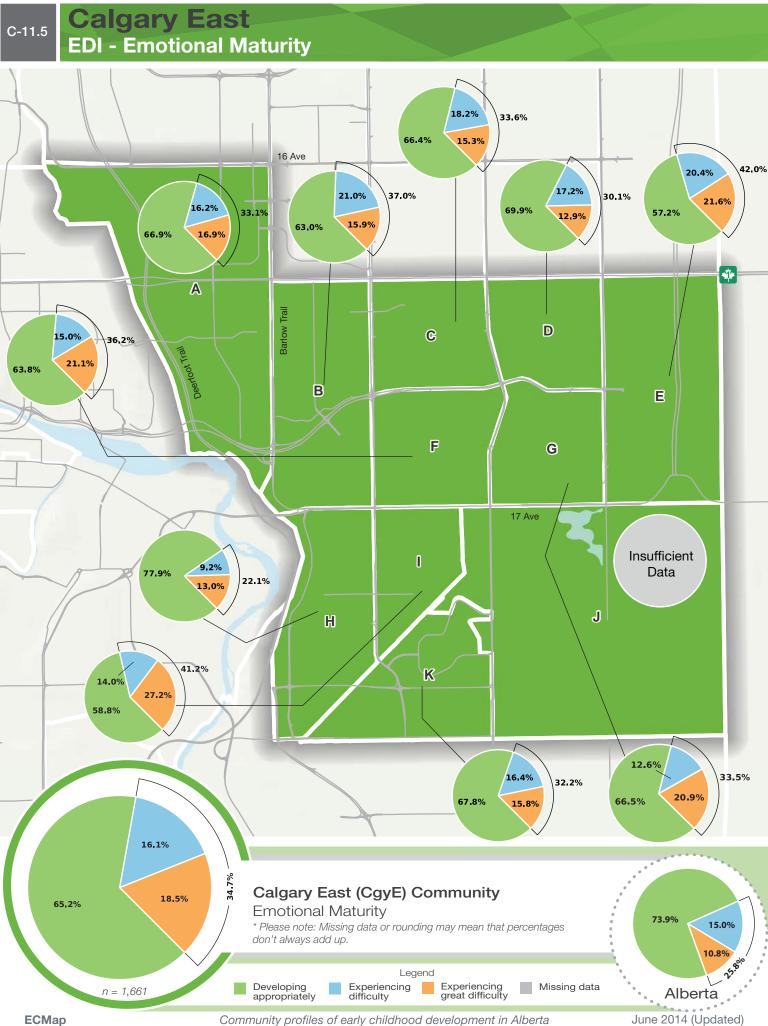
	CgyE	Alberta		CgyE	Alberta
Population	86,240	3,273,778	Unemployment rate	5.0%	4.4%
Children 0-4 years	5,585 (6.5%)	201,365 (6.2%)	Female labour force participation rate	65.4%	66.3%
Median income in 2005 of population 15 years and older	\$24,454.85	\$28,239.14	Percentage of residents with first language other than English/French	27.5%	16.8%
			Percentage of immigrants	26.2%	15.0%

Based on Statistics Canada 2006 census data, which provides the most recent reliable provincewide data.

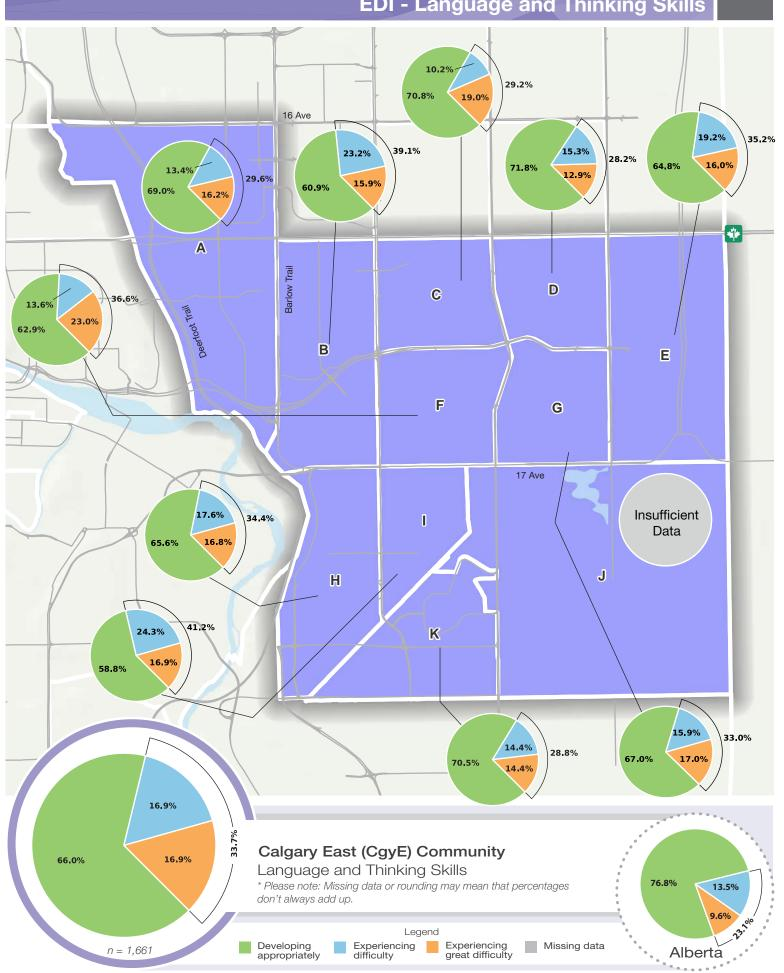
# Calgary East EDI - Physical Health and Well-being



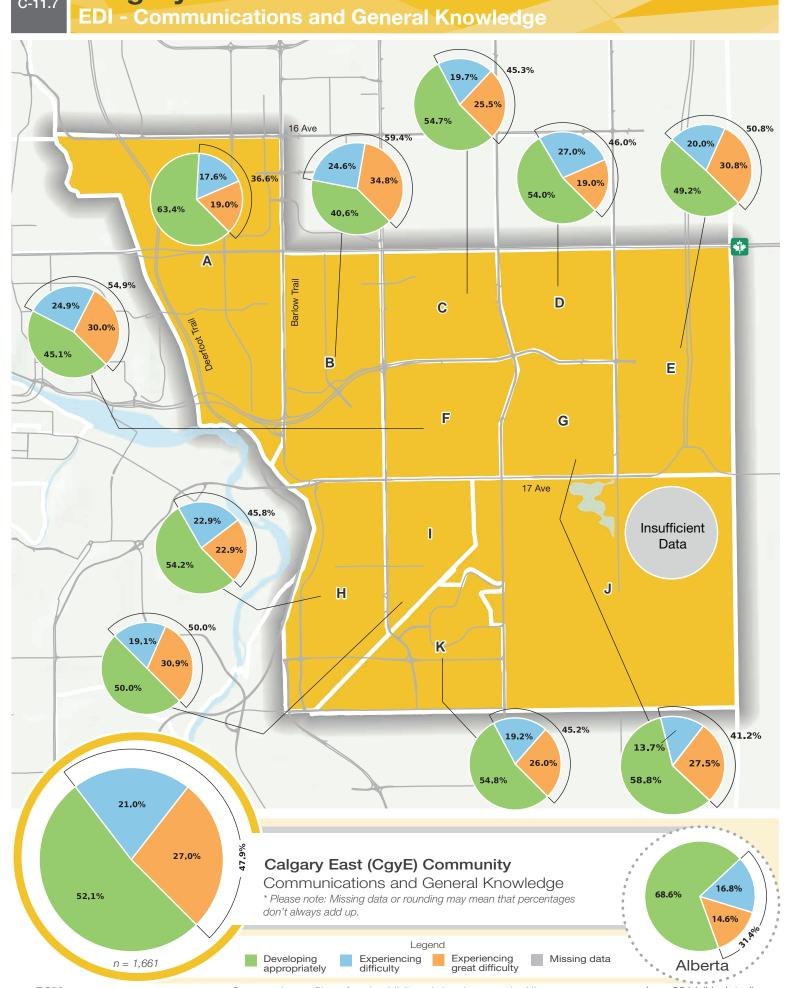






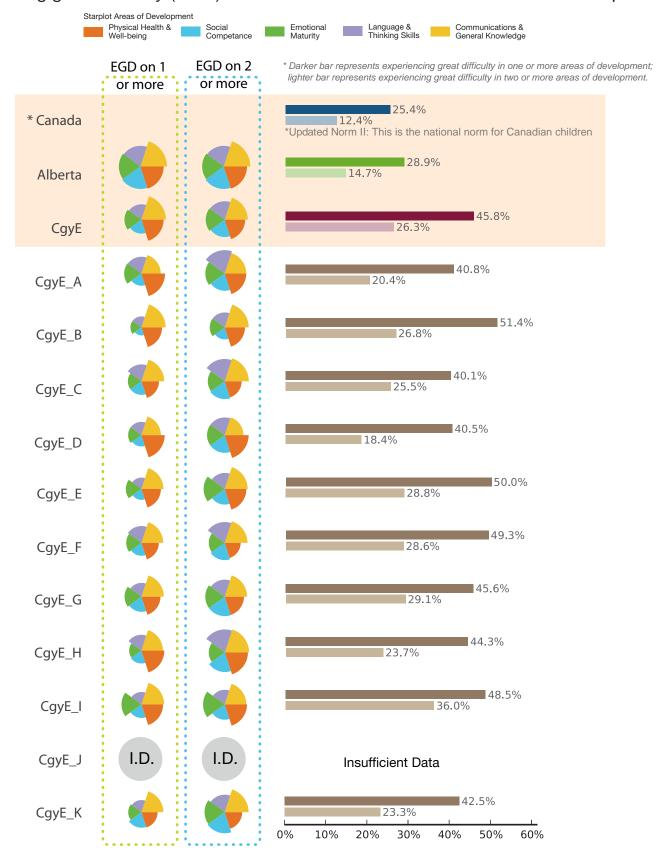


# **Calgary East**



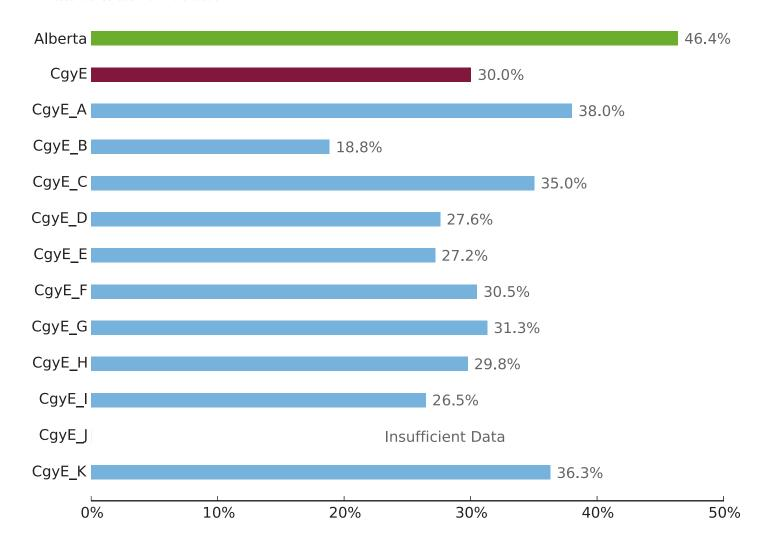
# Calgary East EDI - Experiencing Great Difficulty

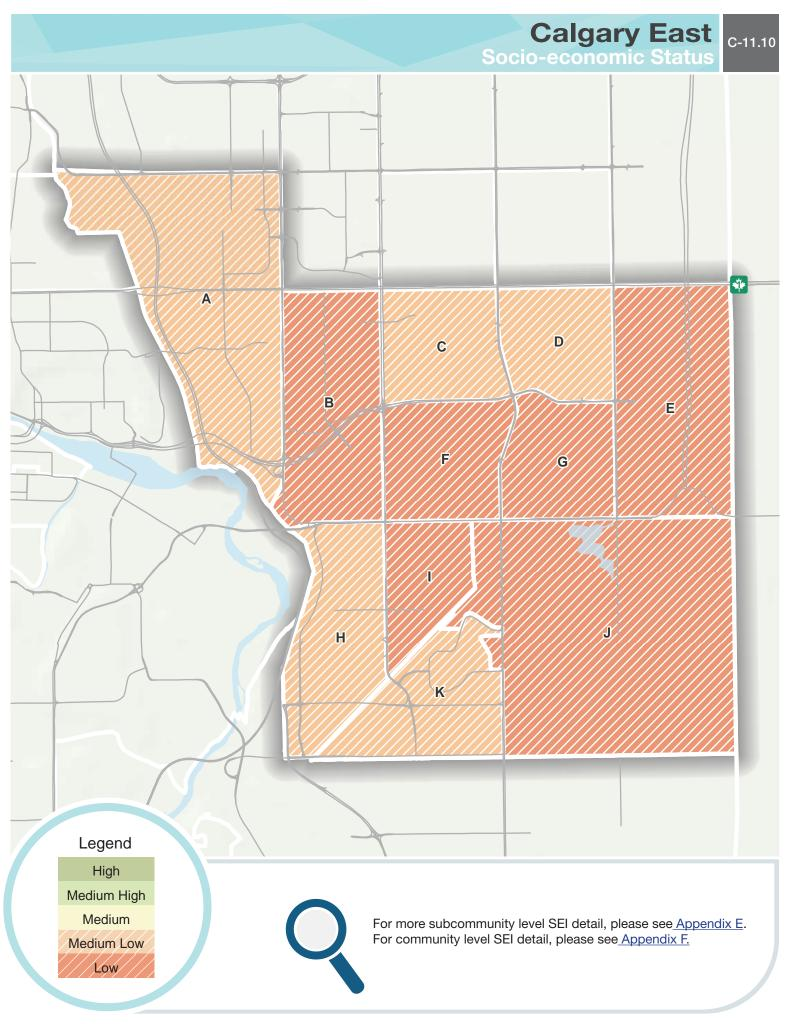
### Experiencing great difficulty (EGD) in one or more and two or more areas of development



### Developing appropriately in all areas of development

\* Please note: Canadian norm not available.





## Community resources summary

This is a list of the community resources accessed by the community both within and outside it's boundary as identified by coalitions using an ECMap template. Further research is being done on these resources.

# # of resources

mapped	Pagauras tuns
	Resource type
185	Other ECD parks; recreation; or community centre asset
170	Park or trail
124	Playground
47	Schools
35	Spiritual centre
19	Licensed day care centre
13	Playschool/Preschool
11	Community hall or community league facility
11	Disability organizations
9	Other early learning and care asset
8	Child- or family-serving agency or organization
5	Cultural/ethnic group organization or facility
2	Food support
2	Head Start/Pre-Kindergarten
2	Low income/poverty family support
2	Other ECD health asset
2	Child and Family Services Authority (CFSA)
2	Parent Link Centre
1	Library
1	Licensed family day homes
1	Organizations providing services primarily for women
1	Other ECD asset
1	Settlement agency or other immigrant/refugee/newcomer organizatio
1	Community health centre or public health centre
655	Total

To see the community resource map for this community, please click <a href="here">here</a>. This map can also be found on the report USB stick. Please refer to the README.pdf file on the report USB stick for more information.