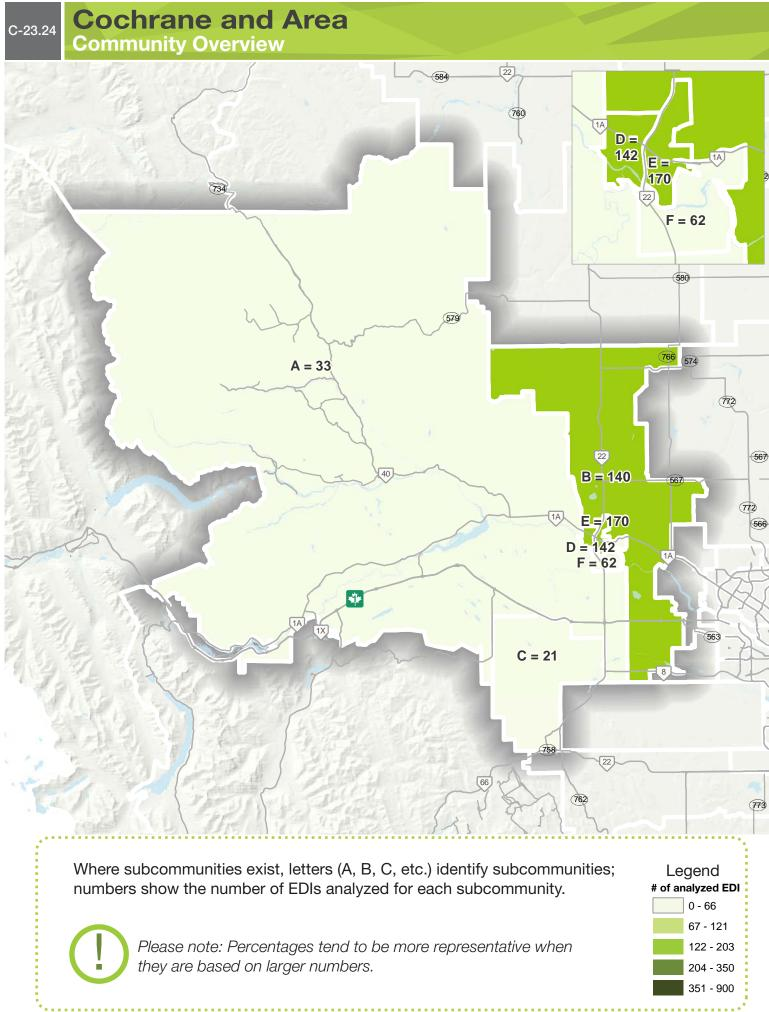


June 2014 (Updated)

Cochrane and Area







Cochrane and AreaAdditional Community Information

EDI Summary:

Number of EDIs available: 654

Number of EDIs used in analysis:568

% of special needs: 0.6%

Age at EDI completion and gender

	Age Groups —							
Gender	≤ 5yrs 2mos N (%)	5yrs 3mos - 5yrs 6mos N (%)	5yrs 7mos - 5yrs 10mos N (%)	> 5yrs 11mos N (%)	Total N (%)			
FS	46 (8.1%)	76 (13.4%)	97 (17.1%)	60 (10.6%)	279 (49.1%)			
MS	28 (4.9%)	77 (13.6%)	103 (18.1%)	81 (14.3%)	289 (50.9%)			
FXMS	74 (13.0%)	153 (26.9%)	200 (35.2%)	141 (24.8%)	568 (100%)			

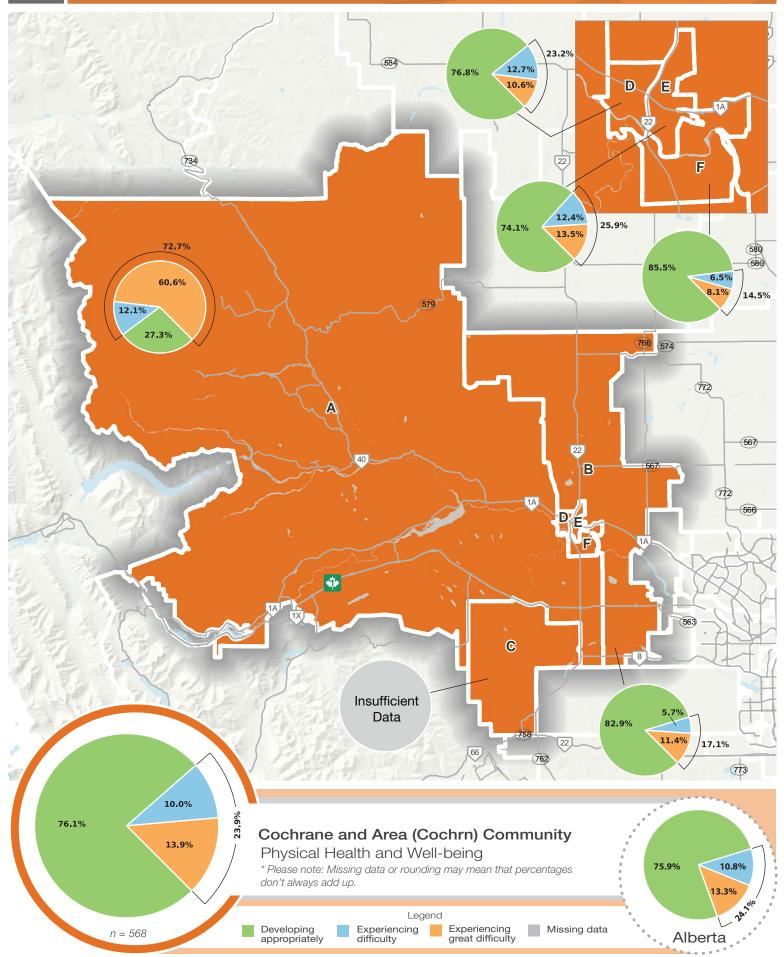
^{*} Please note: The total number of boys and girls in each category may not add up to an exact total because gender may not have been identifed in all questionnaires.

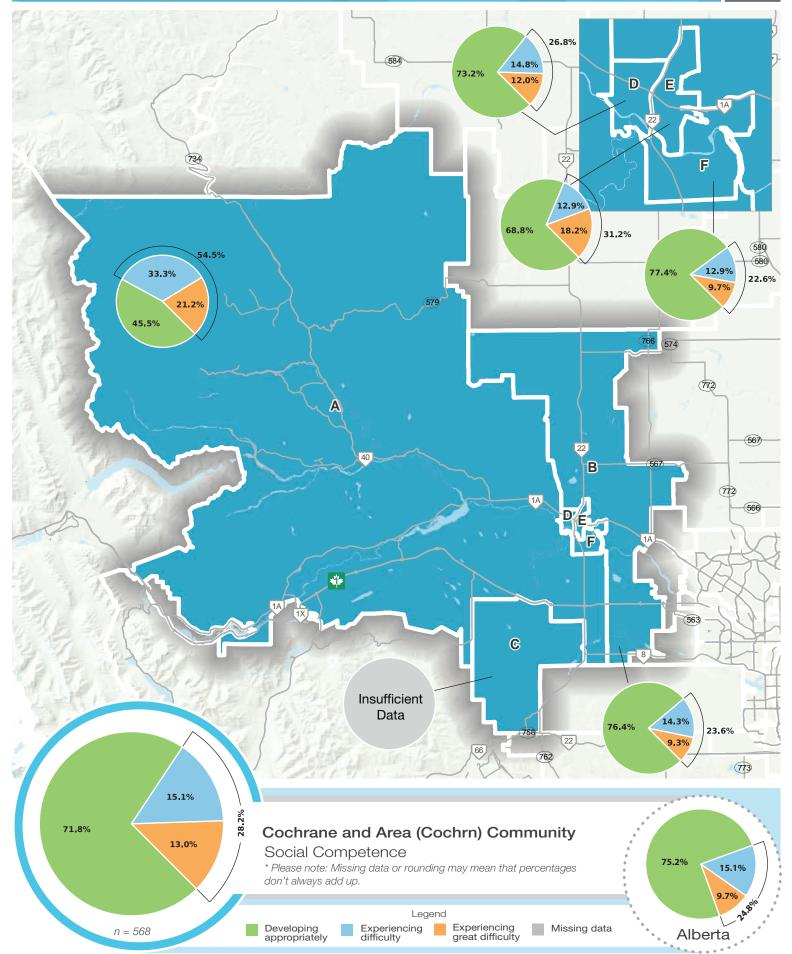
Cochrane and Area (Cochrn) Demographics

	Cochrn	Alberta		Cochrn	Alberta
Population	24,790	3,273,778	Unemployment rate	5.1%	4.4%
Children 0-4 years	1,615 (6.5%)	201,365 (6.2%)	Female labour force participation rate	63.2%	66.3%
Median income in 2005 of population 15 years and older	\$28,100.11	\$28,239.14	Percentage of residents with first language other than English/French	12.2%	16.8%
			Percentage of immigrants	10.4%	15.0%

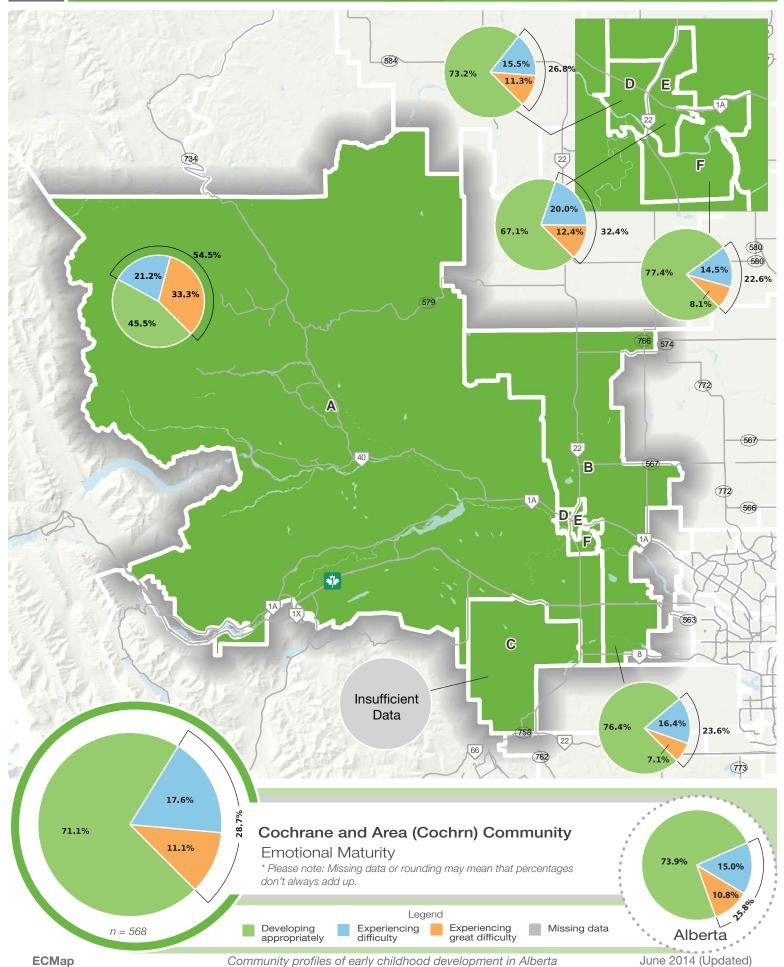
Based on Statistics Canada 2006 census data, which provides the most recent reliable provincewide data.

Cochrane and Area EDI - Physical Health and Well-being

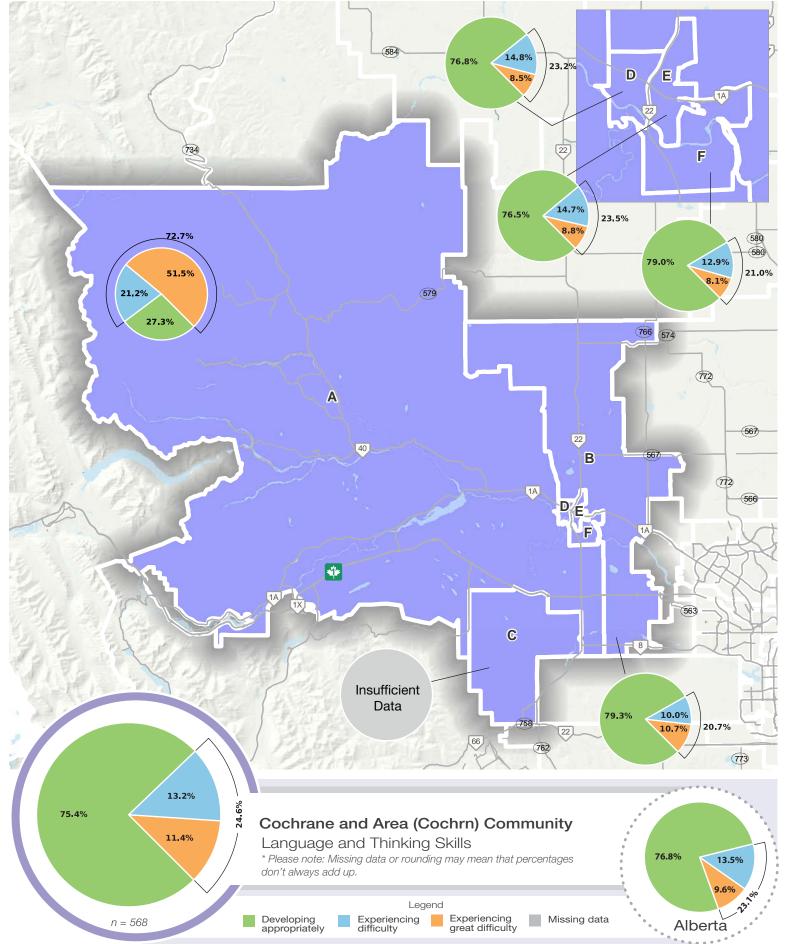




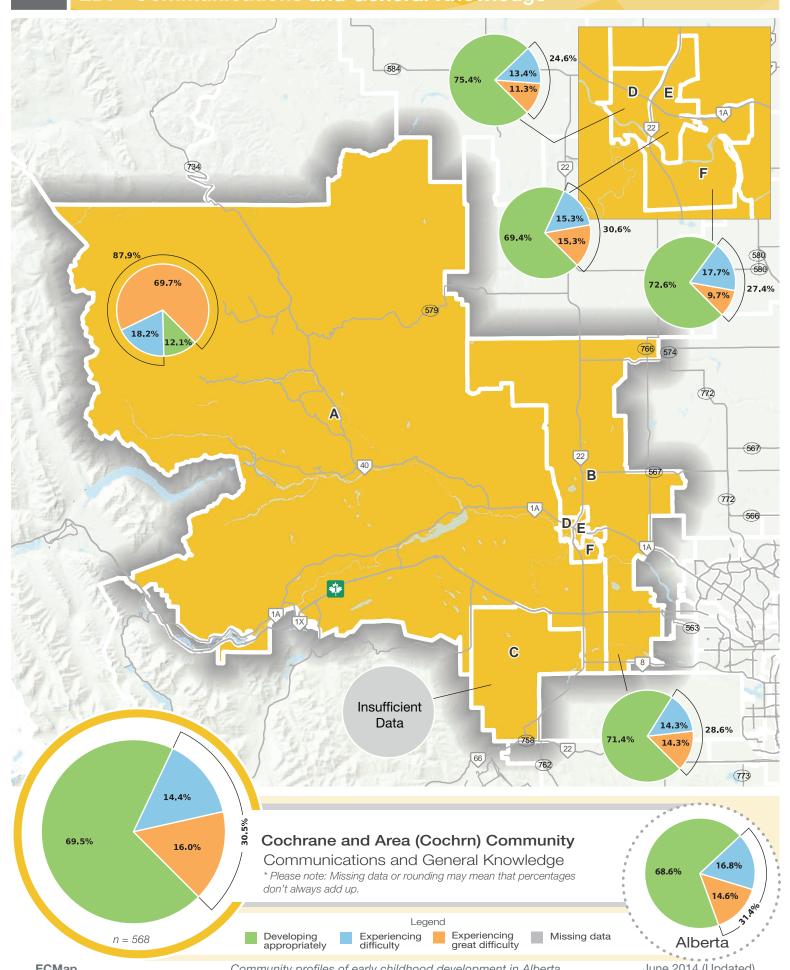
Cochrane and Area EDI - Emotional Maturity



Cochrane and Area EDI - Language and Thinking Skills

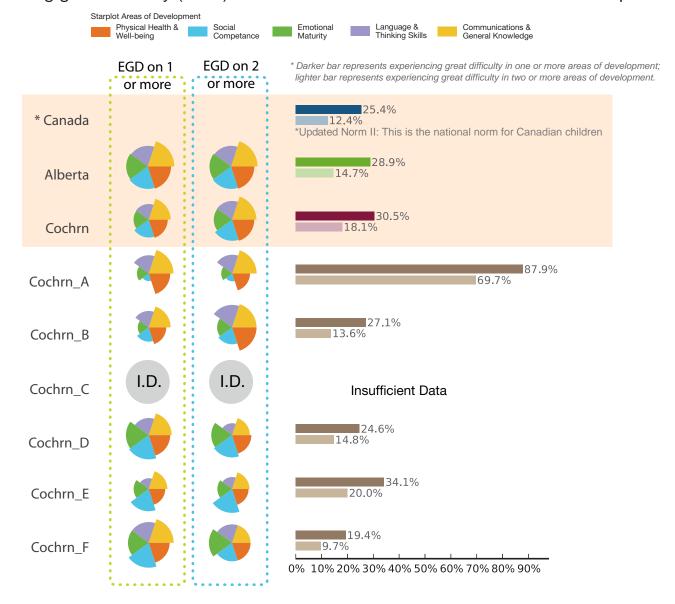


Cochrane and Area EDI - Communications and General Knowledge



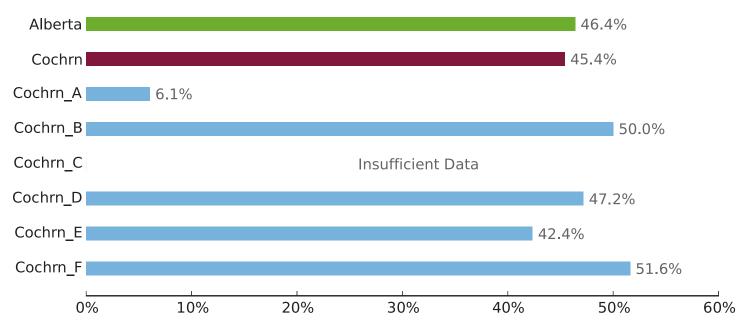
Cochrane and Area EDI - Experiencing Great Difficulty

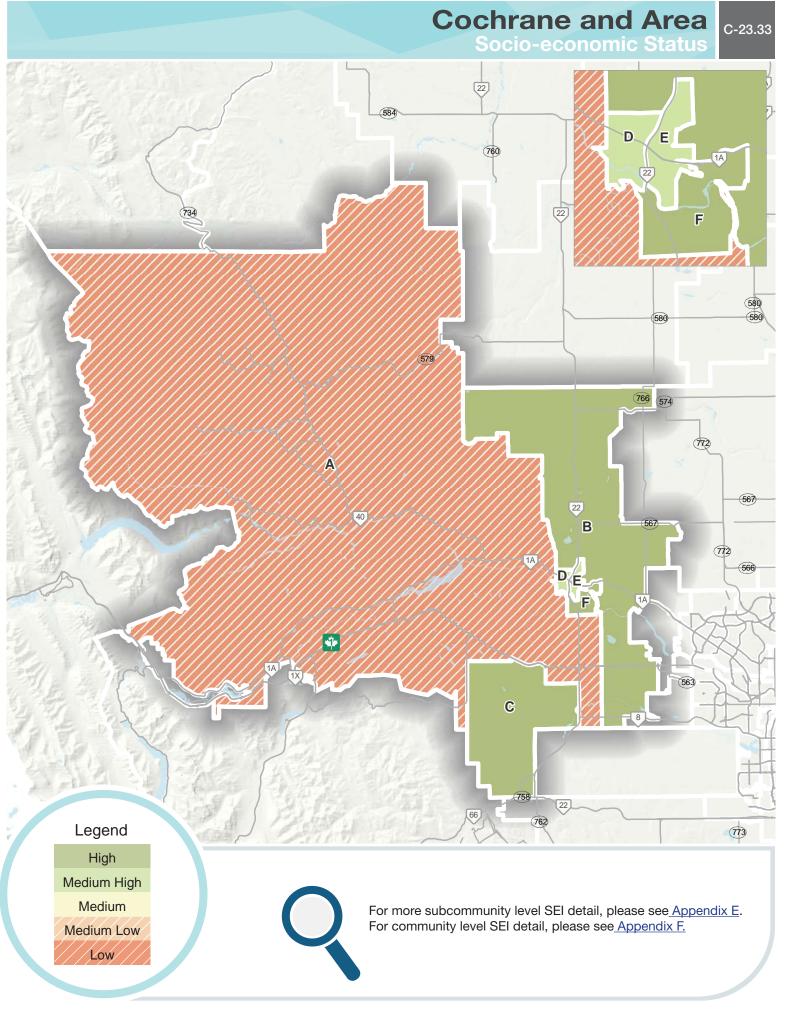
Experiencing great difficulty (EGD) in one or more and two or more areas of development



Developing appropriately in all areas of development

* Please note: Canadian norm not available.







Community resources summary

This is a list of the community resources accessed by the community both within and outside it's boundary as identified by coalitions using an ECMap template. Further research is being done on these resources.

of resources

mapped	Resource type
52	Park or trail
24	Other ECD asset
19	Spiritual centre
18	Schools
11	Playschool/Preschool
10	Community hall or community league facility
6	Child- or family-serving agency or organization
4	Other ECD parks; recreation; or community centre asset
4	Physician office only
4	Playground
2	Mental health services centre
2	Other early learning and care asset
2	Community health centre or public health centre
1	Food support
1	Licensed day care centre
1	Low income/poverty family support
1	Nursery schools
1	Organizations providing services primarily for women
1	Parent Link Centre
1	Recreation centre or community centre
165	Total

To see the community resource map for this community, please click here. This map can also be found on the report USB stick. Please refer to the README.pdf file on the report USB stick for more information.