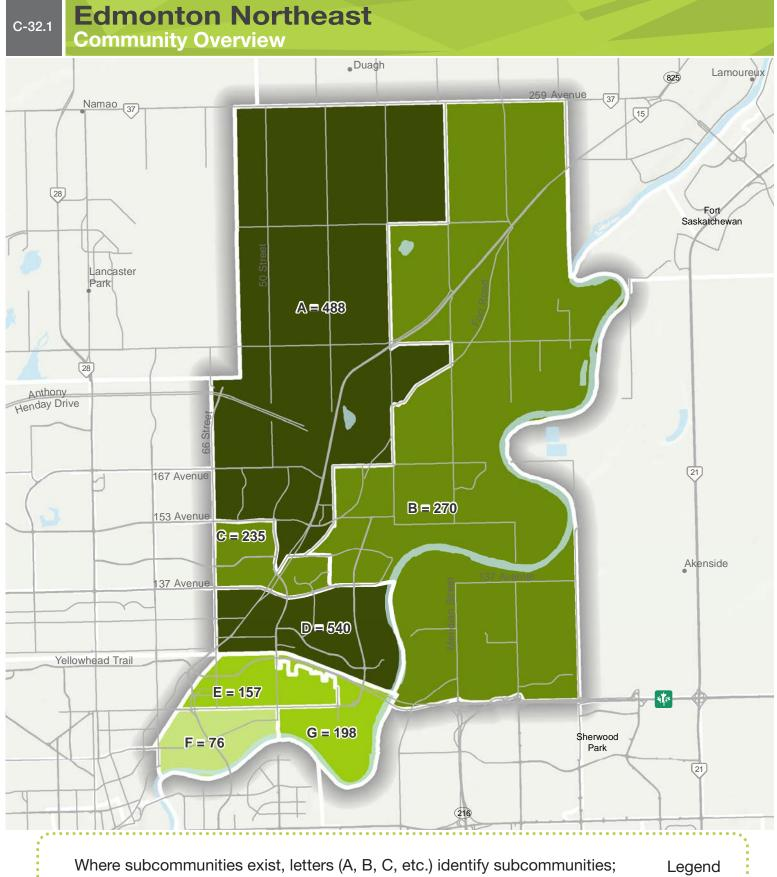


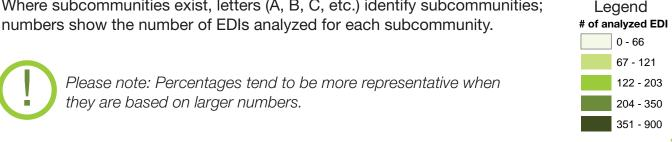
June 2014 (Updated)

Edmonton Northeast









Edmonton Northeast

Additional Community Information

EDI Summary:

Number of EDIs available: 2,428

Number of EDIs used in analysis: 1,964

% of special needs: 3.8%

Age at EDI completion and gender

	Age Groups —							
Gender	≤ 5yrs 2mos N (%)	5yrs 3mos - 5yrs 6mos N (%)	5yrs 7mos - 5yrs 10mos N (%)	> 5yrs 11mos N (%)	Total N (%)			
F	171 (8.7%)	317 (16.1%)	312 (15.9%)	164 (8.4%)	964 (49.1%)			
MS	163 (8.3%)	341 (17.4%)	304 (15.5%)	192 (9.8%)	1,000 (50.9%)			
FYMS	334 (17.0%)	658 (33.5%)	616 (31.4%)	356 (18.1%)	1,964 (100%)			

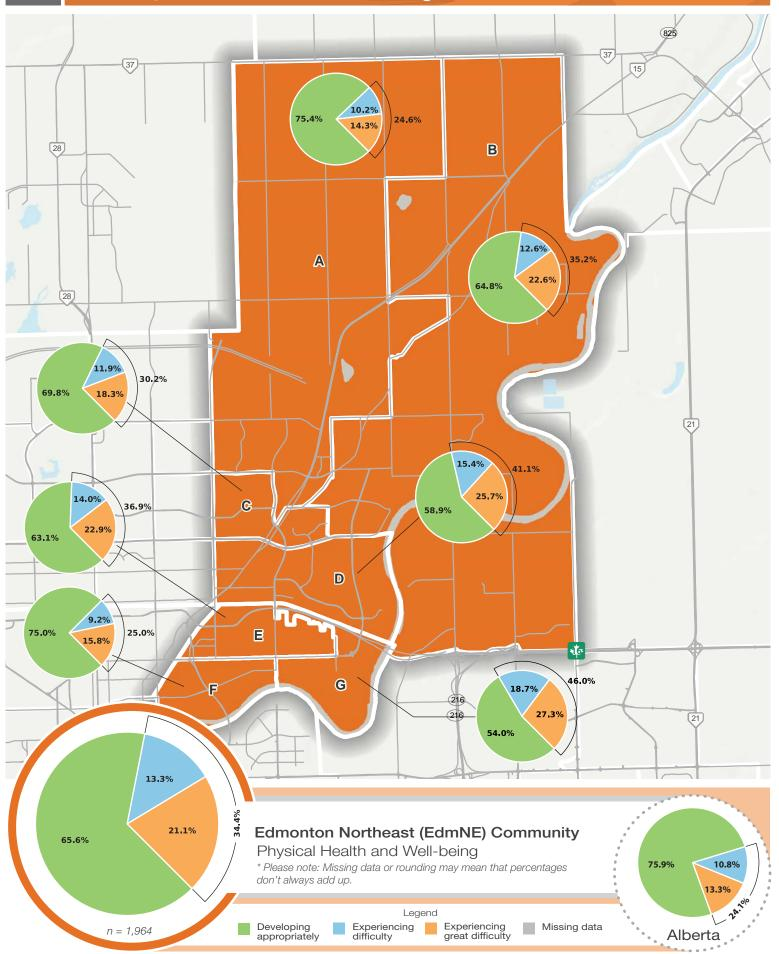
^{*} Please note: The total number of boys and girls in each category may not add up to an exact total because gender may not have been identifed in all questionnaires.

Edmonton Northeast (EdmNE) Demographics

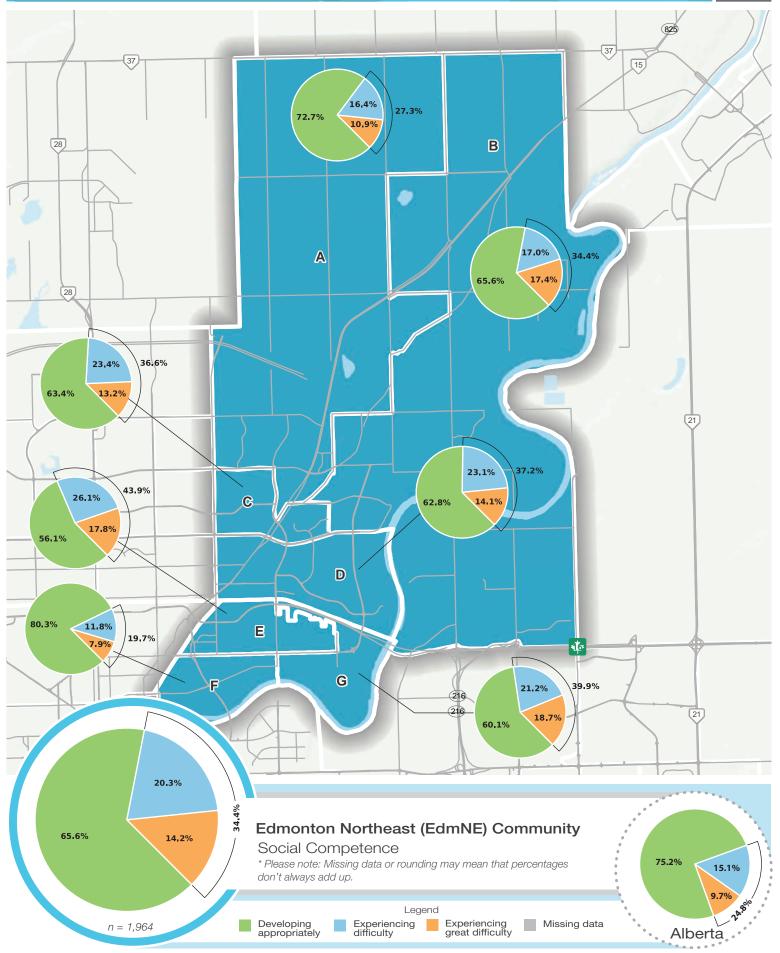
	EdmNE	Alberta		EdmNE	Alberta
Population	85,522	3,273,778	Unemployment rate	5.2%	4.4%
Children 0-4 years	5,210 (6.1%)	201,365 (6.2%)	Female labour force participation rate	65.9%	66.3%
Median income in 2005 of population 15 years and older	\$27,180.55	\$28,239.14	Percentage of residents with first language other than English/French	22.5%	16.8%
			Percentage of immigrants	18.6%	15.0%

Based on Statistics Canada 2006 census data, which provides the most recent reliable provincewide data.

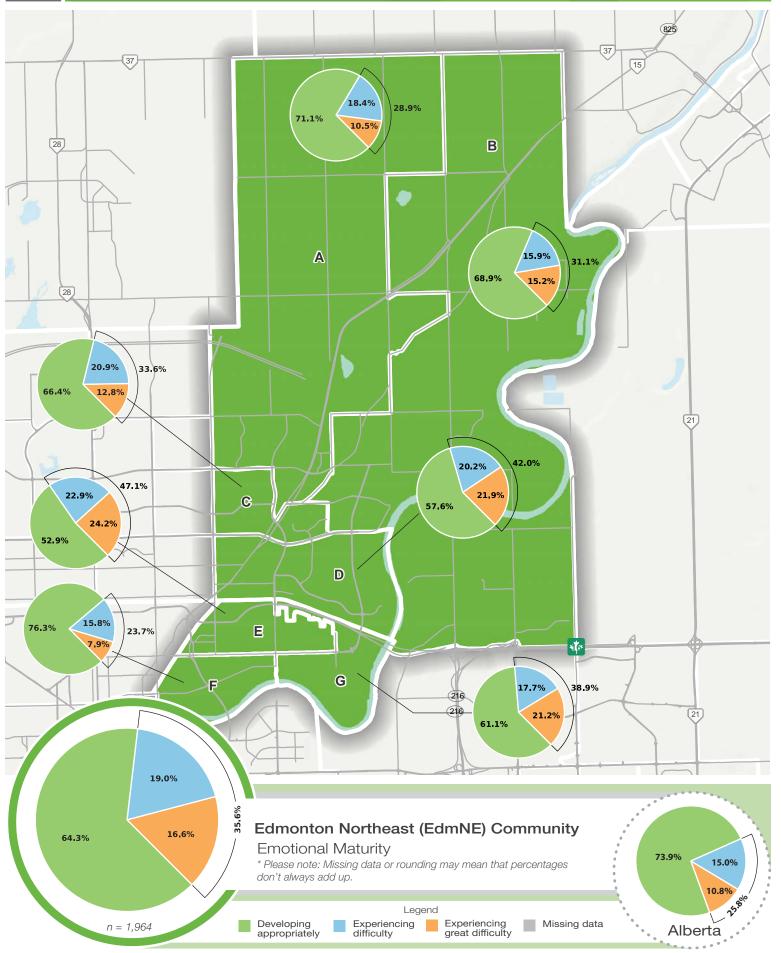
Edmonton Northeast EDI - Physical Health and Well-being



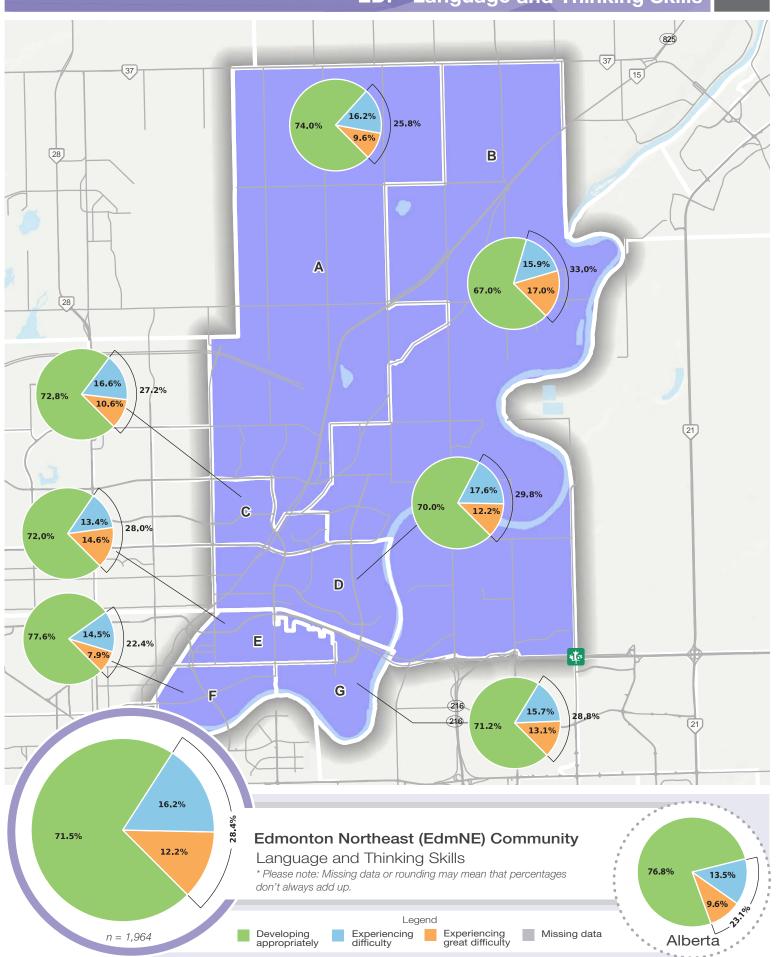
Edmonton Northeast EDI - Social Competence



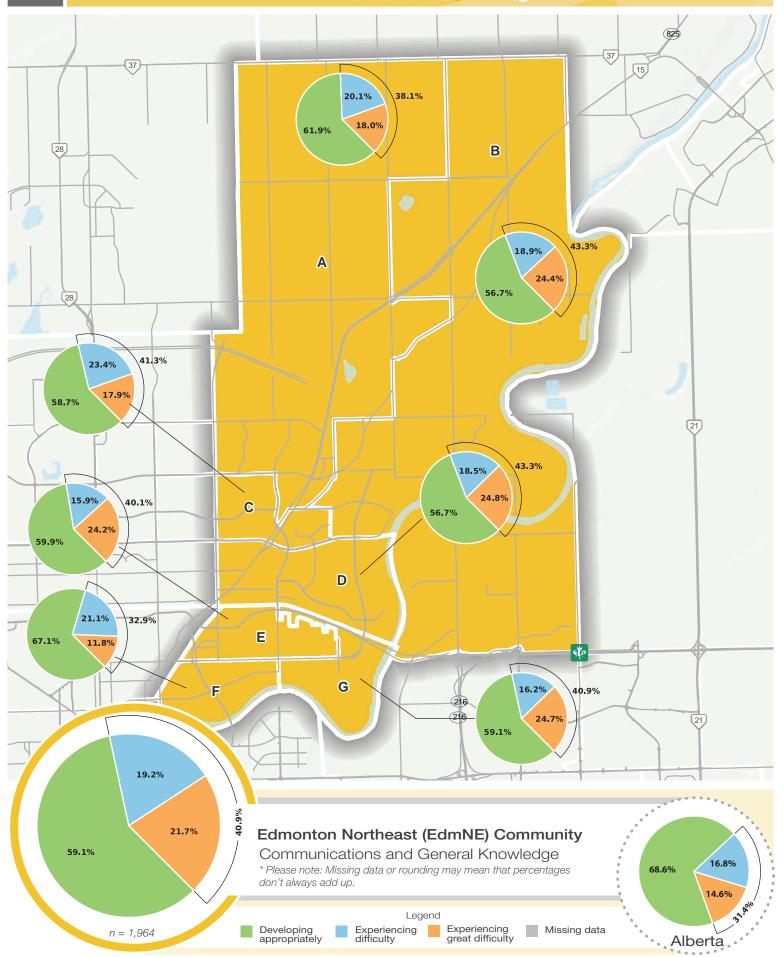
Edmonton Northeast EDI - Emotional Maturity



Edmonton Northeast EDI - Language and Thinking Skills

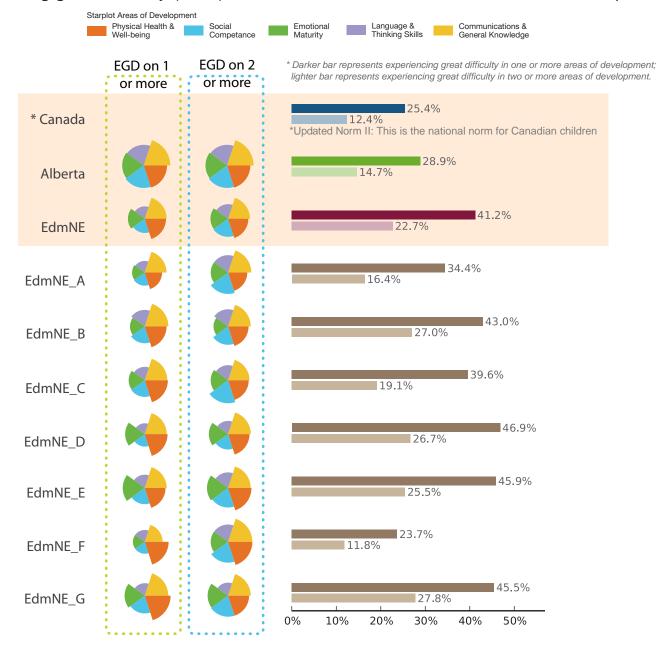


Edmonton NortheastEDI - Communications and General Knowledge



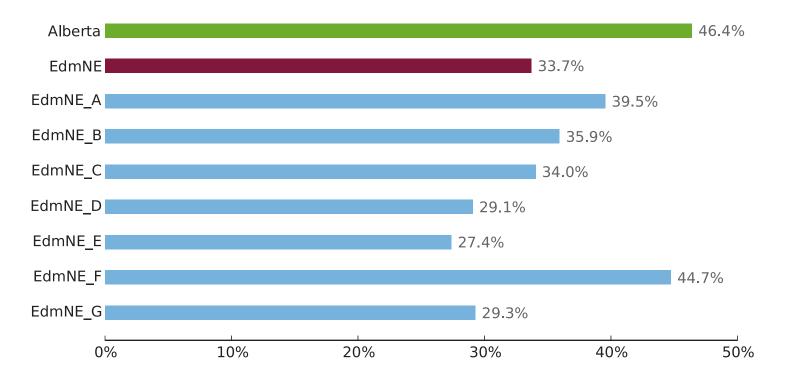
Edmonton Northeast EDI - Experiencing Great Difficulty

Experiencing great difficulty (EGD) in one or more and two or more areas of development



Developing appropriately in all areas of development

* Please note: Canadian norm not available.



Edmonton Northeast

Community Resources

Community resources summary

This is a list of the community resources accessed by the community both within and outside it's boundary as identified by coalitions using an ECMap template. Further research is being done on these resources.

of

resources

mapped	Resource type
138	Park or trail
96	Other ECD parks; recreation; or community centre asset
62	Playground
41	Schools
26	Community hall or community league facility
23	Other early learning and care asset
21	Licensed day care centre
18	Playschool/Preschool
18	Spiritual centre
12	Food support
6	Recreation centre or community centre
5	Cultural/ethnic group organization or facility
4	Head Start/Pre-Kindergarten
4	Other ECD asset
2	Addiction services centre
2	Hospital
2	Library
2	Child and Family Services Authority (CFSA)
2	Other child- and family-serving asset
2	Physician office only
1	Housing support
1	Art gallery or museum
1	Other medical practitioner office
1	Community health centre or public health centre
490	Total

To see the community resource map for this community, please click here. This map can also be found on the report USB stick. Please refer to the README.pdf file on the report USB stick for more information.