

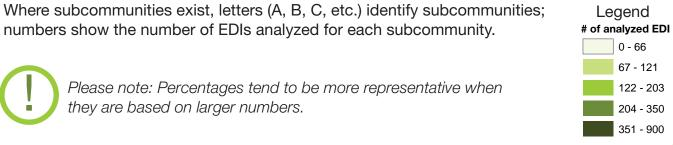
June 2014 (Updated)

Elk Point and Area









EDI Summary:

Number of EDIs available: 110 Number of EDIs used in analysis:92

% of special needs: 3.6%

Age at EDI completion and gender

	Age Groups —						
Gender	≤ 5yrs 2mos N (%)	5yrs 3mos - 5yrs 6mos N (%)	5yrs 7mos - 5yrs 10mos N (%)	> 5yrs 11mos N (%)	Total N (%)		
FO	5 (5.4%)	14 (15.2%)	15 (16.3%)	11 (12.0%)	45 (48.9%)		
M	4 (4.3%)	8 (8.7%)	14 (15.2%)	21 (22.8%)	47 (51.1%)		
FYM	9 (9.8%)	22 (23.9%)	29 (31.5%)	32 (34.8%)	92 (100%)		

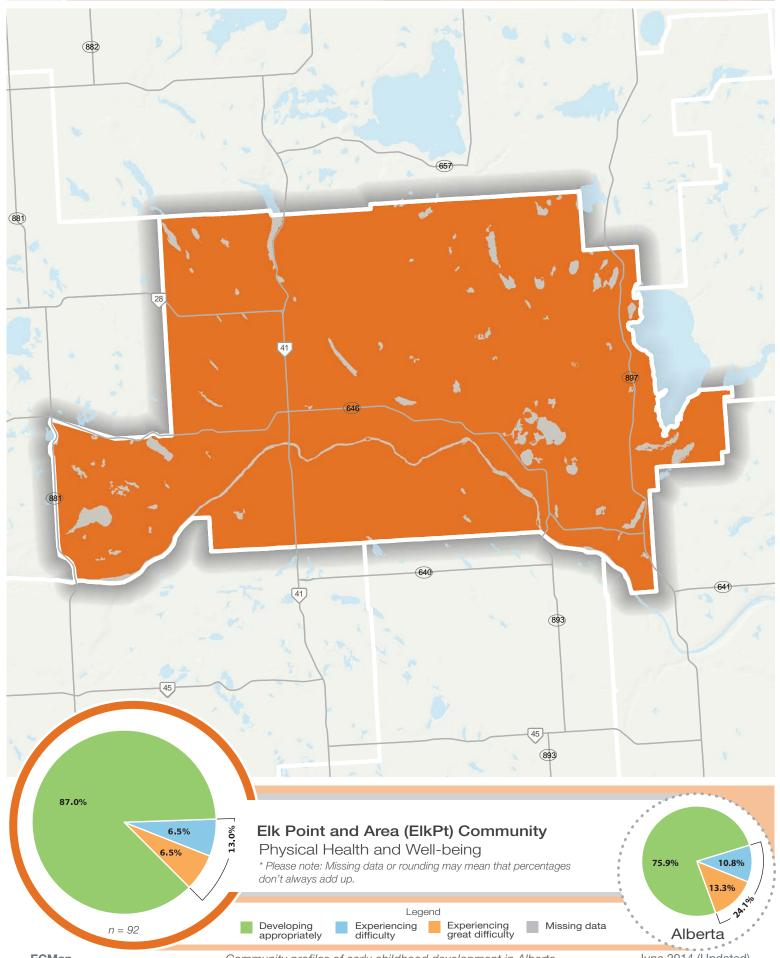
^{*} Please note: The total number of boys and girls in each category may not add up to an exact total because gender may not have been identifed in all questionnaires.

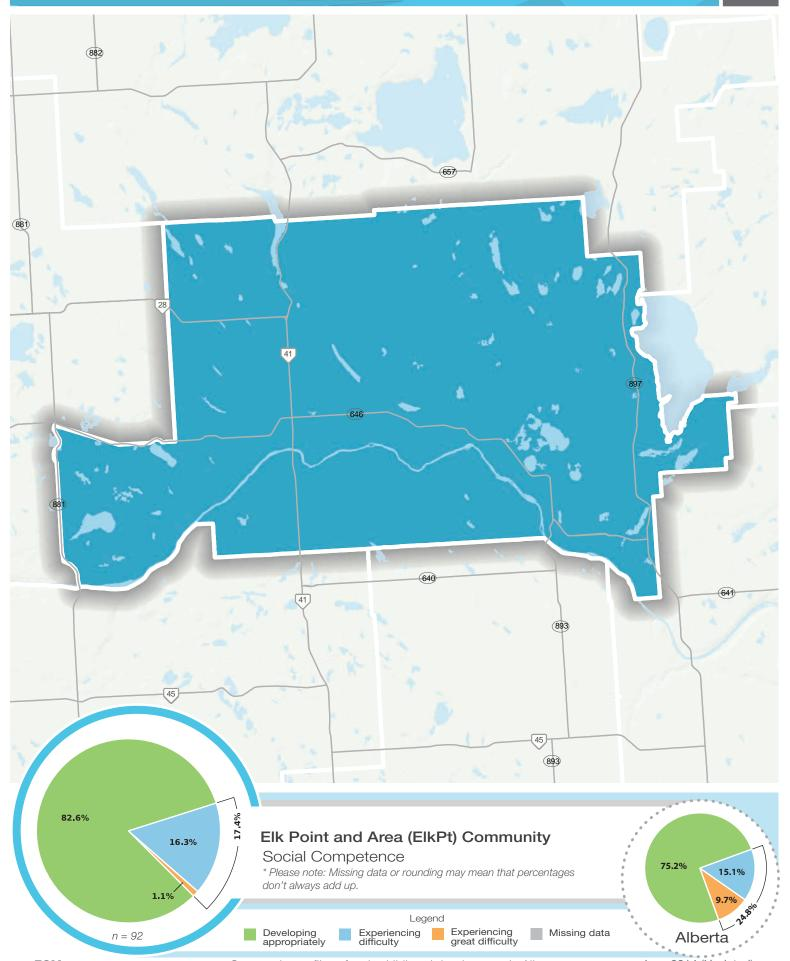
Elk Point and Area (ElkPt) Demographics

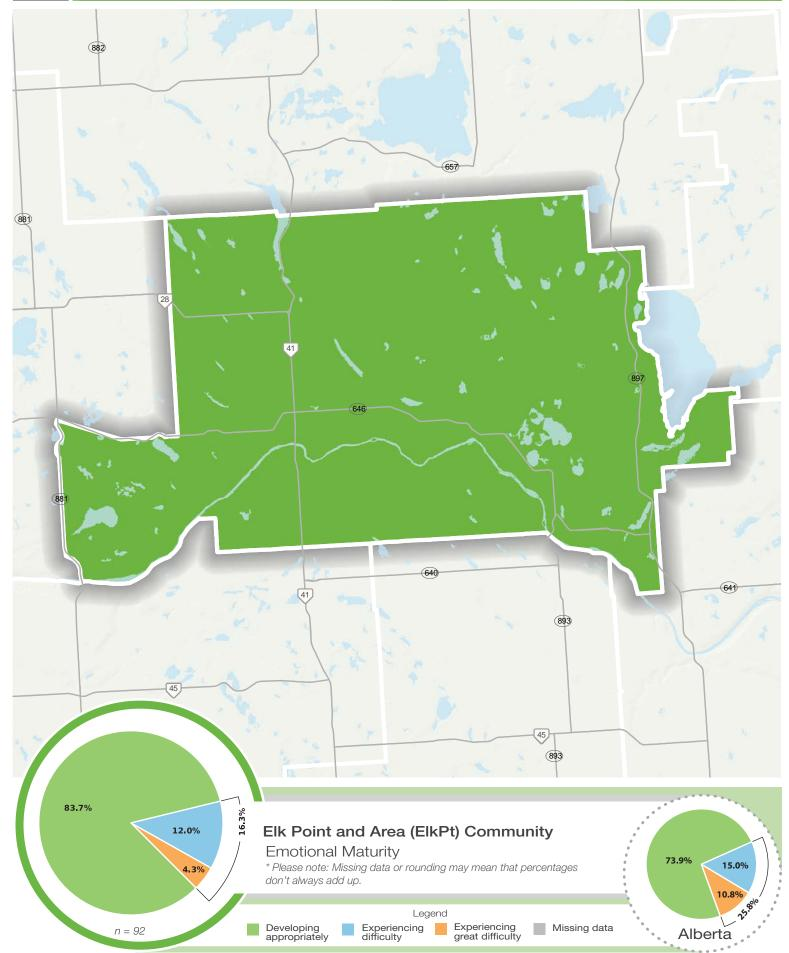
	ElkPt	Alberta		ElkPt	Alberta
Population	4,214	3,273,778	Unemployment rate	7.6%	4.4%
Children 0-4 years	350 (8.3%)	201,365 (6.2%)	Female labour force participation rate	56.5%	66.3%
Median income in 2005 of population 15 years and older	\$20,974.62	\$28,239.14	Percentage of residents with first language other than English/French	15.4%	16.8%
			Percentage of immigrants	4.2%	15.0%

Based on Statistics Canada 2006 census data, which provides the most recent reliable provincewide data.

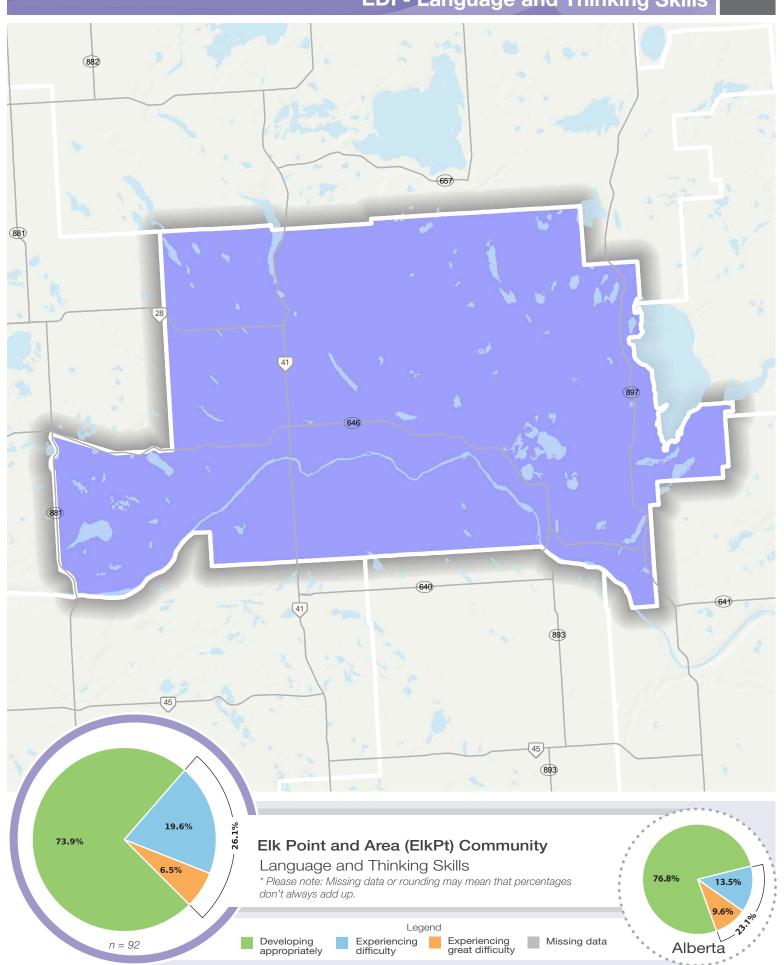
Elk Point and Area EDI - Physical Health and Well-being



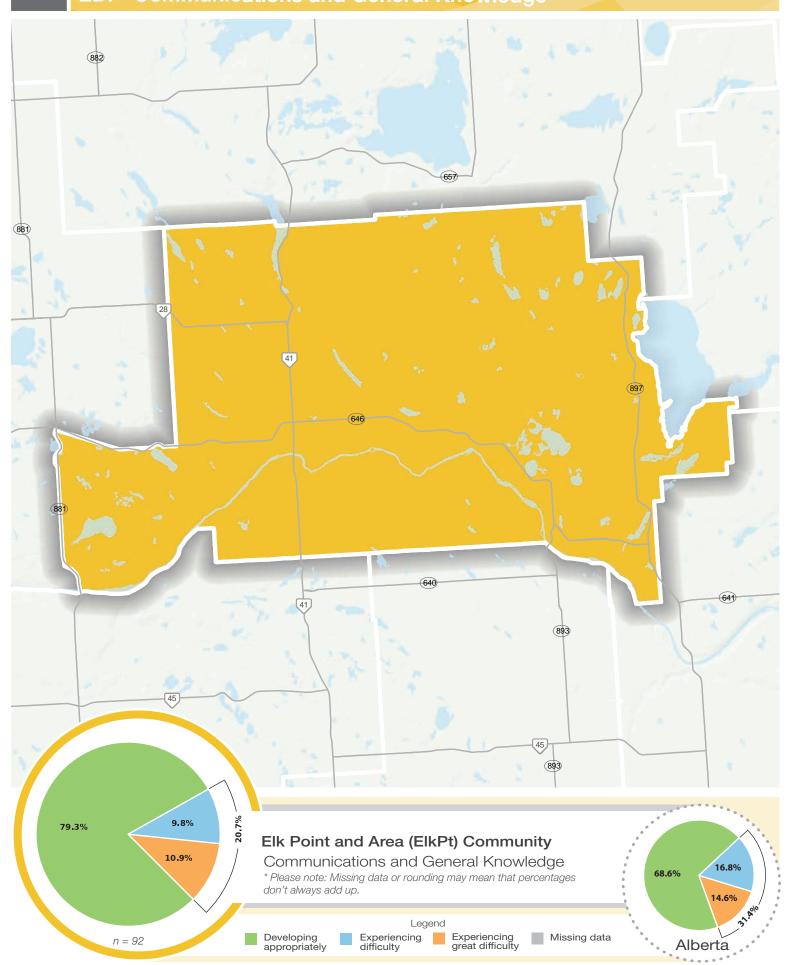




Elk Point and Area EDI - Language and Thinking Skills

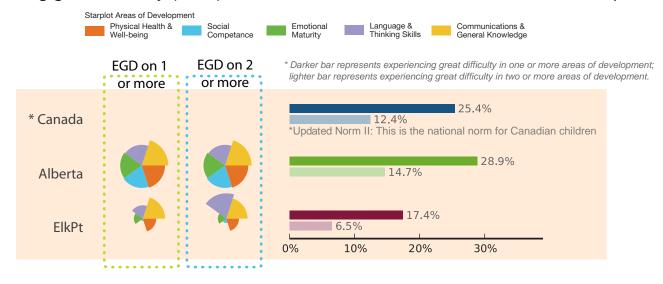


Elk Point and Area EDI - Communications and General Knowledge

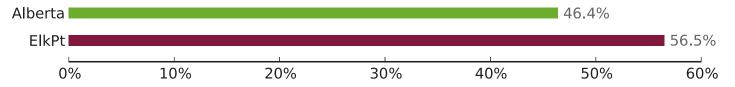


Elk Point and Area EDI - Experiencing Great Difficulty

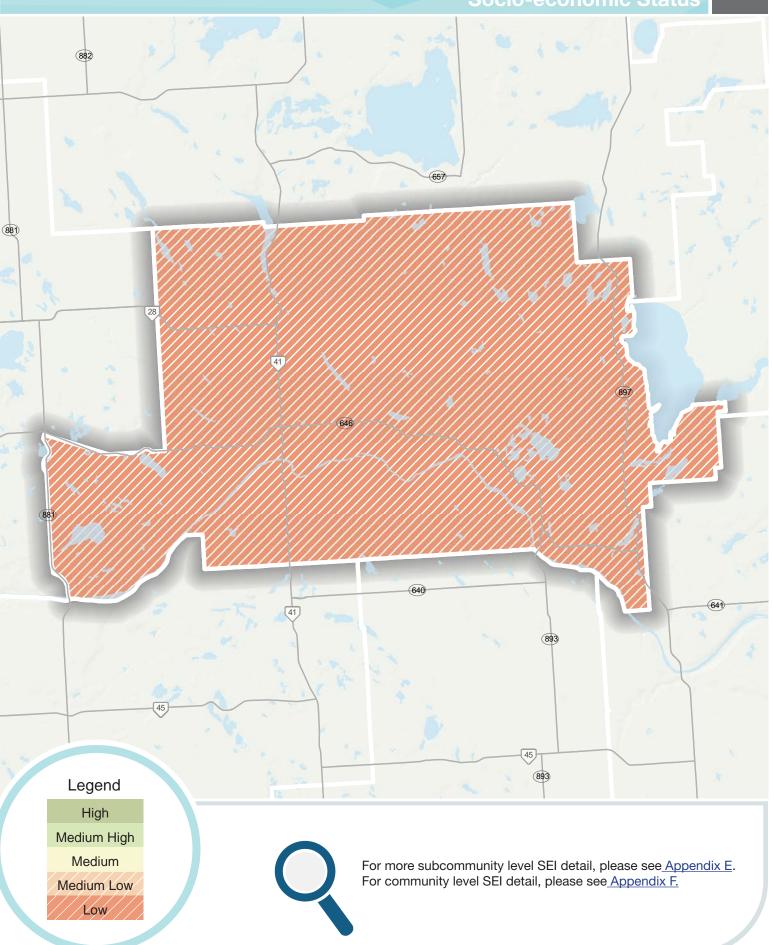
Experiencing great difficulty (EGD) in one or more and two or more areas of development



Developing appropriately in all areas of development * Please note: Canadian norm not available.



Socio-economic Statu



Elk Point and Area

Community Resources

Community resources summary

This is a list of the community resources accessed by the community both within and outside it's boundary as identified by coalitions using an ECMap template. Further research is being done on these resources.

of resources

mapped Resource type

• • •	
9	Park or trail
6	Spiritual centre
4	Community hall or community league facility
4	Schools
3	Playground
3	Recreation centre or community centre
2	Physician office only
2	Child- or family-serving agency or organization
2	Community health centre or public health centre
1	Library
1	Licensed day care centre
1	Live performance space
1	Art gallery or museum
1	Other ECD arts; music and culture asset
1	Other ECD asset
1	Other ECD religious or spiritual asset
1	Other early learning and care asset
1	Other medical practitioner office
44	Total

To see the community resource map for this community, please click here. This map can also be found on the report USB stick. Please refer to the README.pdf file on the report USB stick for more information.