

June 2014 (Updated)

Innisfail





InnisfailCommunity Overview



Where subcommunities exist, letters (A, B, C, etc.) identify subcommunities; numbers show the number of EDIs analyzed for each subcommunity.



Please note: Percentages tend to be more representative when they are based on larger numbers.





67 - 121 122 - 203

204 - 350

351 - 900 June 2014 (Updated)

EDI Summary:

Number of EDIs available: 276

Number of EDIs used in analysis:206

% of special needs: 0.4%

Age at EDI completion and gender

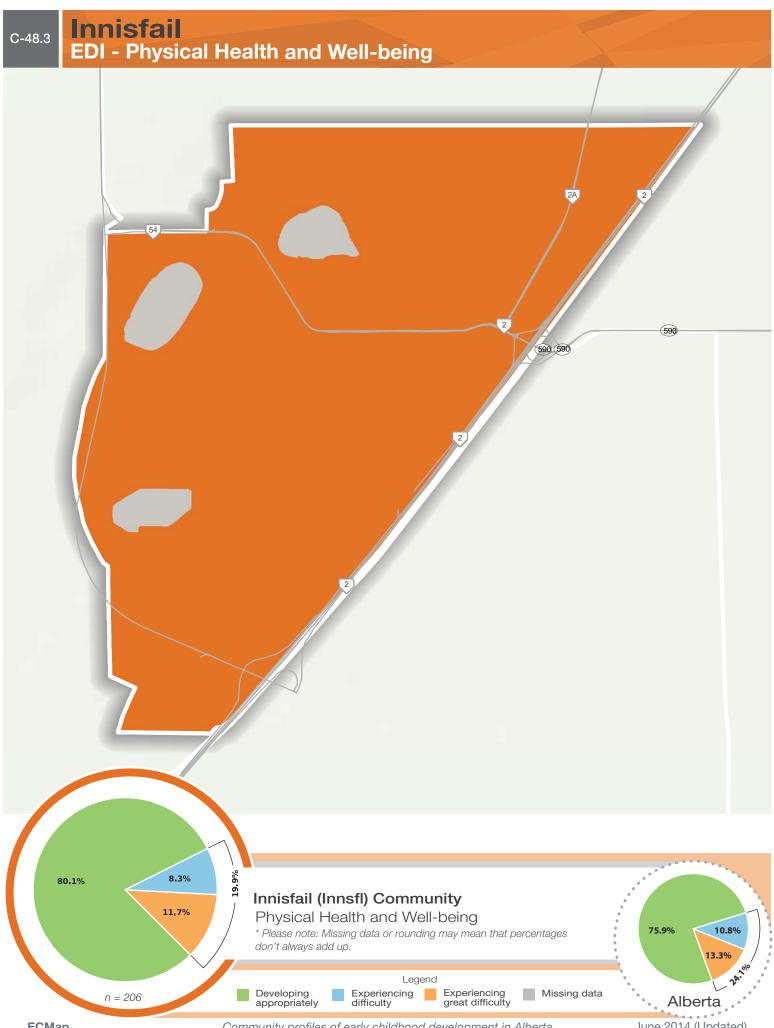
	Age Groups —					
Gender	≤ 5yrs 2mos N (%)	5yrs 3mos - 5yrs 6mos N (%)	5yrs 7mos - 5yrs 10mos N (%)	> 5yrs 11mos N (%)	Total N (%)	
FS	9 (4.4%)	31 (15.0%)	24 (11.7%)	26 (12.6%)	90 (43.7%)	
M	11 (5.3%)	40 (19.4%)	41 (19.9%)	24 (11.7%)	116 (56.3%)	
FYM	20 (9.7%)	71 (34.5%)	65 (31.6%)	50 (24.3%)	206 (100%)	

^{*} Please note: The total number of boys and girls in each category may not add up to an exact total because gender may not have been identifed in all questionnaires.

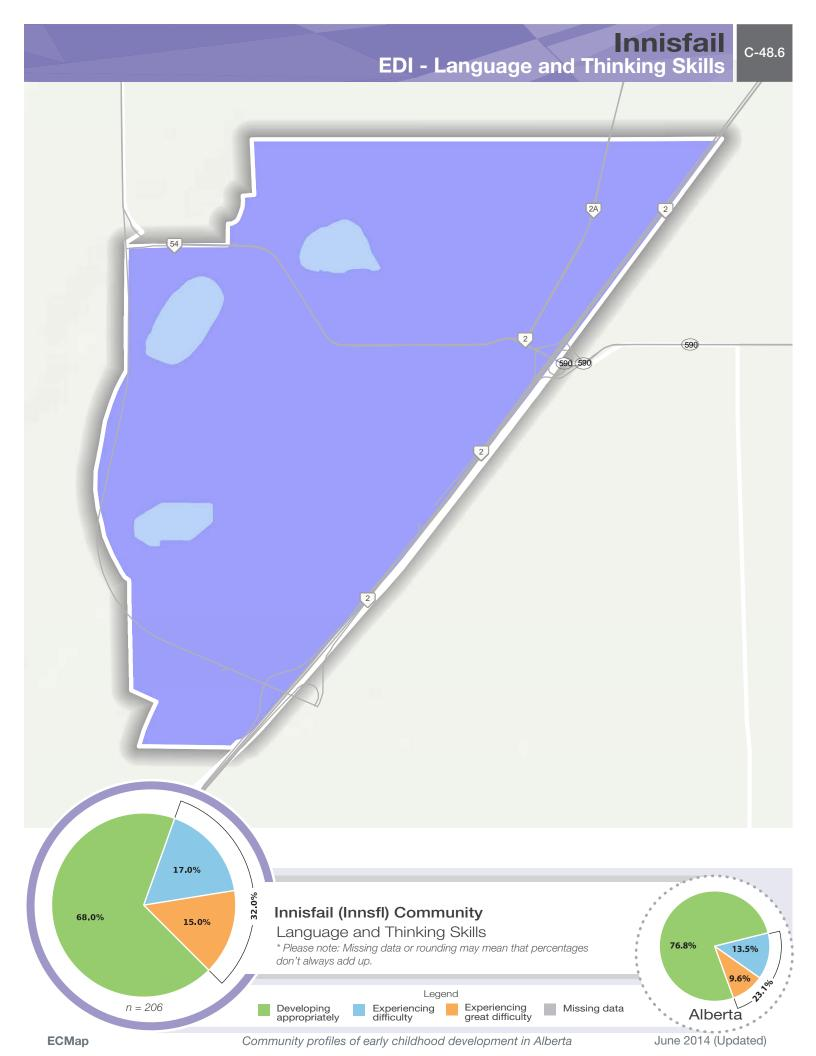
Innisfail (Innsfl) Demographics

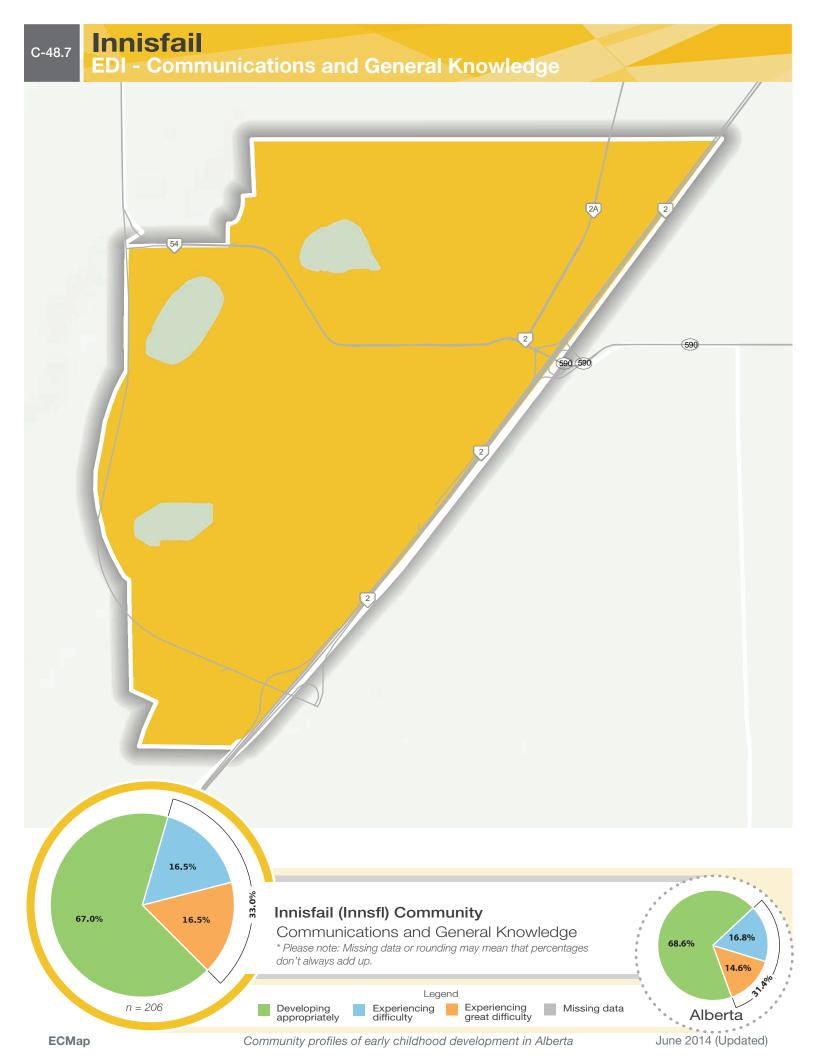
	Innsfl	Alberta		Innsfl	Alberta
Population	7,316	3,273,778	Unemployment rate	4.1%	4.4%
Children 0-4 years	450 (6.2%)	201,365 (6.2%)	Female labour force participation rate	62.6%	66.3%
Median income in 2005 of population 15 years and older	\$26,299.80	\$28,239.14	Percentage of residents with first language other than English/French	4.2%	16.8%
			Percentage of immigrants	4.7%	15.0%

Based on Statistics Canada 2006 census data, which provides the most recent reliable provincewide data.

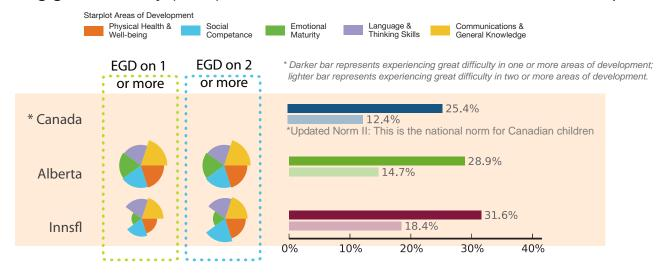




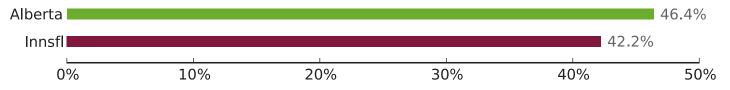


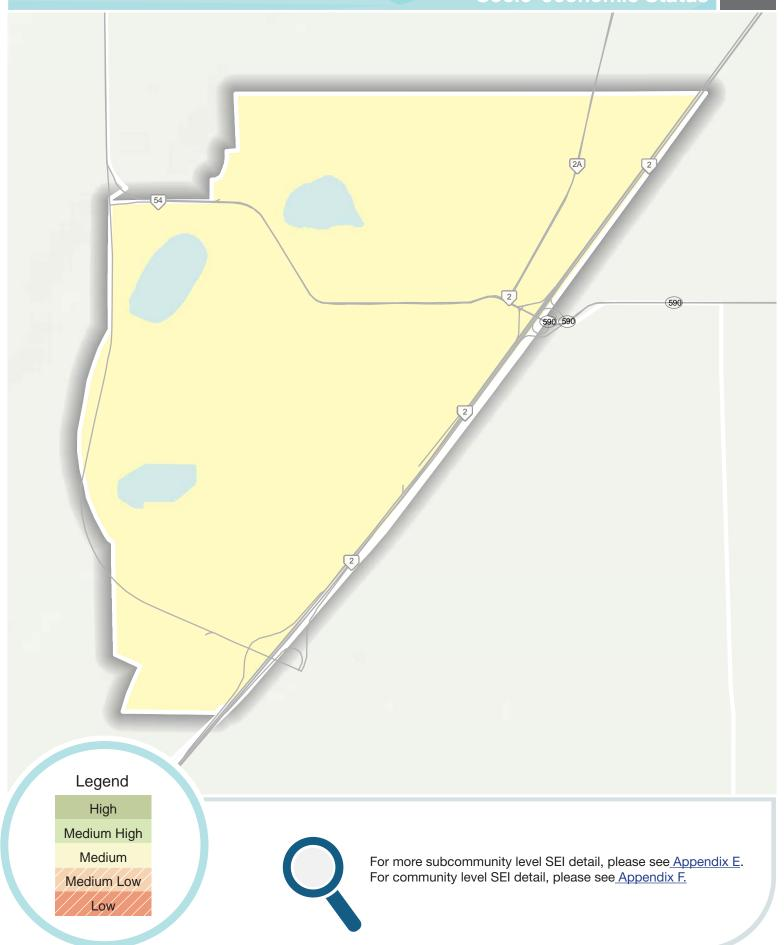


Experiencing great difficulty (EGD) in one or more and two or more areas of development



Developing appropriately in all areas of development * Please note: Canadian norm not available.





Community resources summary

This is a list of the community resources accessed by the community both within and outside it's boundary as identified by coalitions using an ECMap template. Further research is being done on these resources.

of resources

1

1

1

74

Other portable ECD asset

Community hall or community league facility

Park or trail

Total

mapped	Resource type
20	Playground
11	Spiritual centre
6	Child- or family-serving agency or organization
5	Other ECD parks; recreation; or community centre asset
5	Recreation centre or community centre
5	Community health centre or public health centre
3	Portable ECD parks; recreation or community centre asset
2	Other ECD asset
2	Playschool/Preschool
2	Portable ECD health support
1	Food support
1	Hospital
1	Library
1	Licensed day care centre
1	Licensed family day homes
1	Live performance space
1	Art gallery or museum
1	Organizations providing services primarily for women
1	Child and Family Services Authority (CFSA)
1	Other early learning and care asset

To see the community resource map for this community, please click here. This map can also be found on the report USB stick. Please refer to the README.pdf file on the report USB stick for more information.