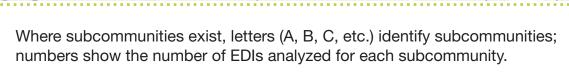


June 2014 (Updated)

Manning and District







Worsley

726

Cleardale



Please note: Percentages tend to be more representative when they are based on larger numbers.



986

No ikewin

Deadwood

Manning North Star

35

689

Dixonville



64

Manning and District Additional Community Information

EDI Summary:

Number of EDIs available: 115

Number of EDIs used in analysis:88

% of special needs: 1.7%

Age at EDI completion and gender

	Age Groups —					
Gender	≤ 5yrs 2mos N (%)	5yrs 3mos - 5yrs 6mos N (%)	5yrs 7mos - 5yrs 10mos N (%)	> 5yrs 11mos N (%)	Total N (%)	
F	3 (3.4%)	8 (9.1%)	18 (20.5%)	16 (18.2%)	45 (51.1%)	
MS	7 (8.0%)	8 (9.1%)	11 (12.5%)	17 (19.3%)	43 (48.9%)	
FM	10 (11.4%)	16 (18.2%)	29 (33.0%)	33 (37.5%)	88 (100%)	

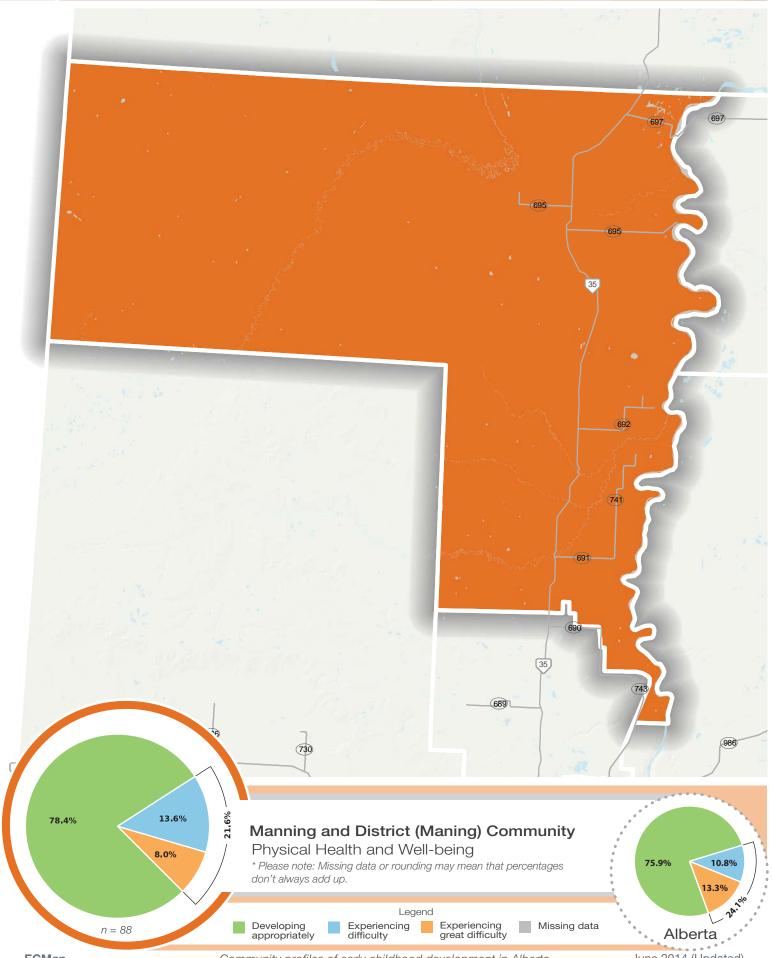
^{*} Please note: The total number of boys and girls in each category may not add up to an exact total because gender may not have been identifed in all questionnaires.

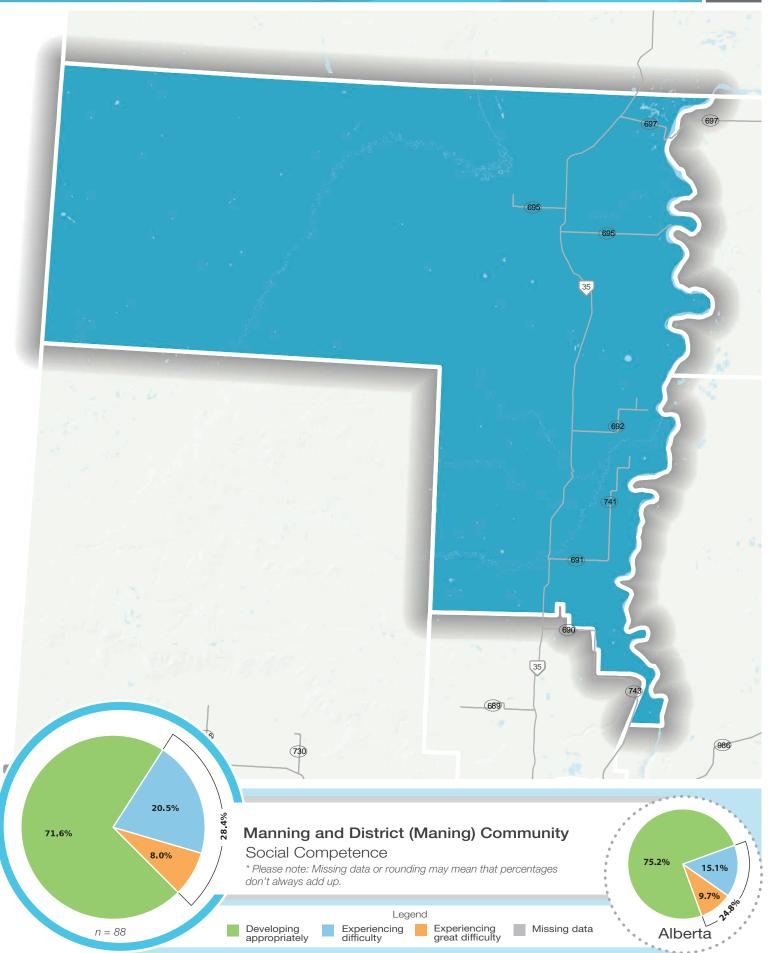
Manning and District (Maning) Demographics

	Maning	Alberta		Maning	Alberta
Population	3,326	3,273,778	Unemployment rate	7.3%	4.4%
Children 0-4 years	235 (7.1%)	201,365 (6.2%)	Female labour force participation rate	63.9%	66.3%
Median income in 2005 of population 15 years and older	\$20,982.33	\$28,239.14	Percentage of residents with first language other than English/French	8.3%	16.8%
			Percentage of immigrants	3.7%	15.0%

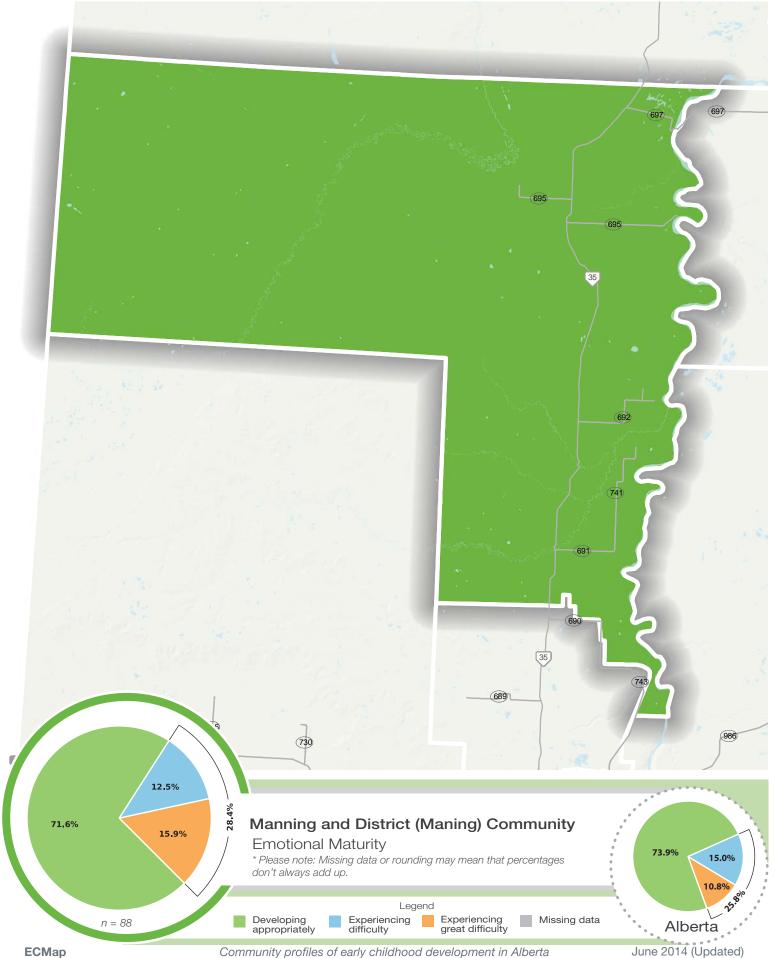
Based on Statistics Canada 2006 census data, which provides the most recent reliable provincewide data.

Manning and District EDI - Physical Health and Well-being

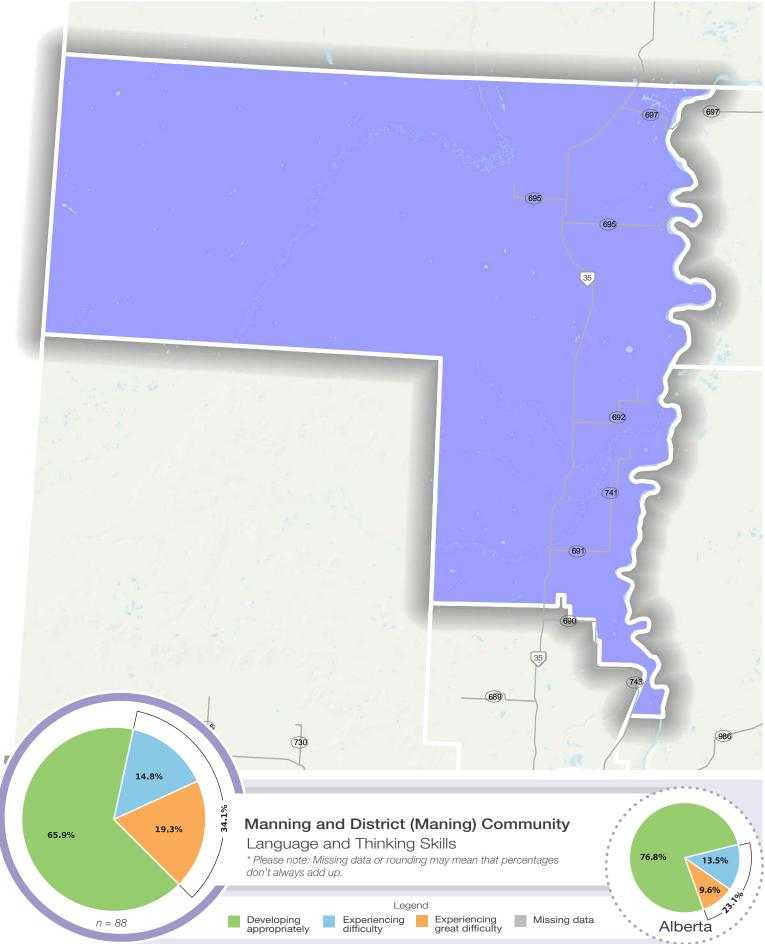




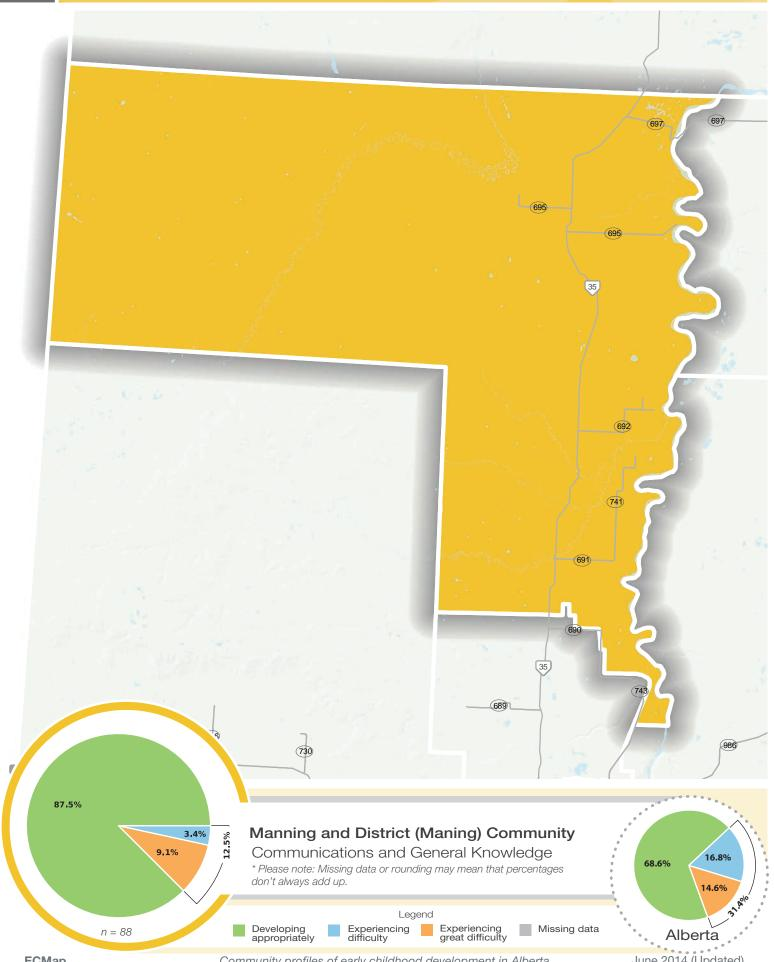
Manning and District EDI - Emotional Maturity



Manning and District EDI - Language and Thinking Skills

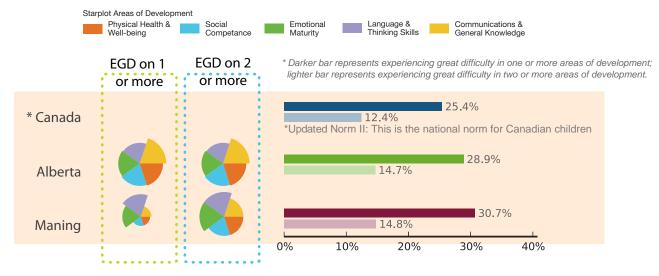


Manning and District EDI - Communications and General Knowledge



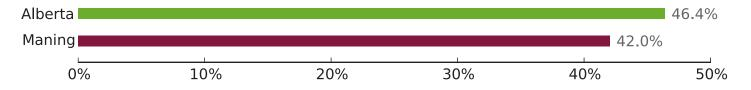
Manning and District EDI - Experiencing Great Difficulty

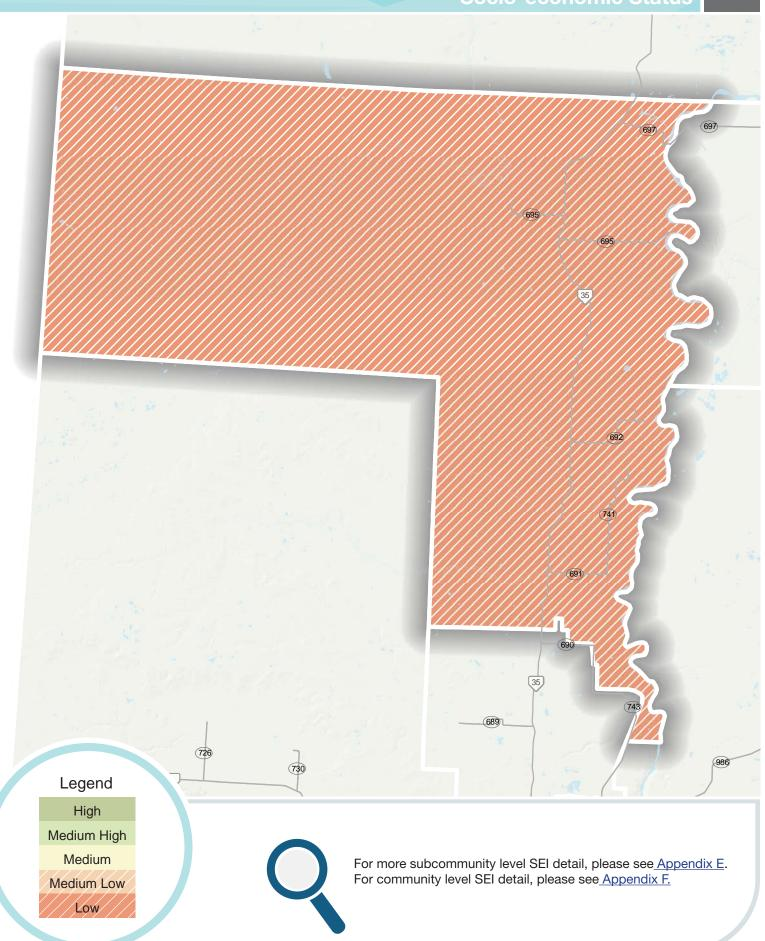
Experiencing great difficulty (EGD) in one or more and two or more areas of development



Developing appropriately in all areas of development

* Please note: Canadian norm not available.





Manning and District

Community Resources

Community resources summary

This is a list of the community resources accessed by the community both within and outside it's boundary as identified by coalitions using an ECMap template. Further research is being done on these resources.

#	of
reso	urces

mapped	Resource type		
11	Playground		
10	Other ECD parks; recreation; or community centre asset		
5	Recreation centre or community centre		
5	Spiritual centre		
4	Library		
4	Child- or family-serving agency or organization		
4	Schools		
3	Other ECD asset		
3	Community hall or community league facility		
2	Licensed day care centre		
2	Other ECD arts; music and culture asset		
2	Parent Link Centre		
2	Park or trail		
2	Community health centre or public health centre		
1	Head Start/Pre-Kindergarten		
1	Hospital		
1	Art gallery or museum		
1	Low income/poverty family support		
1	Playschool/Preschool		
64	Total		

To see the community resource map for this community, please click here. This map can also be found on the report USB stick. Please refer to the README.pdf file on the report USB stick for more information.