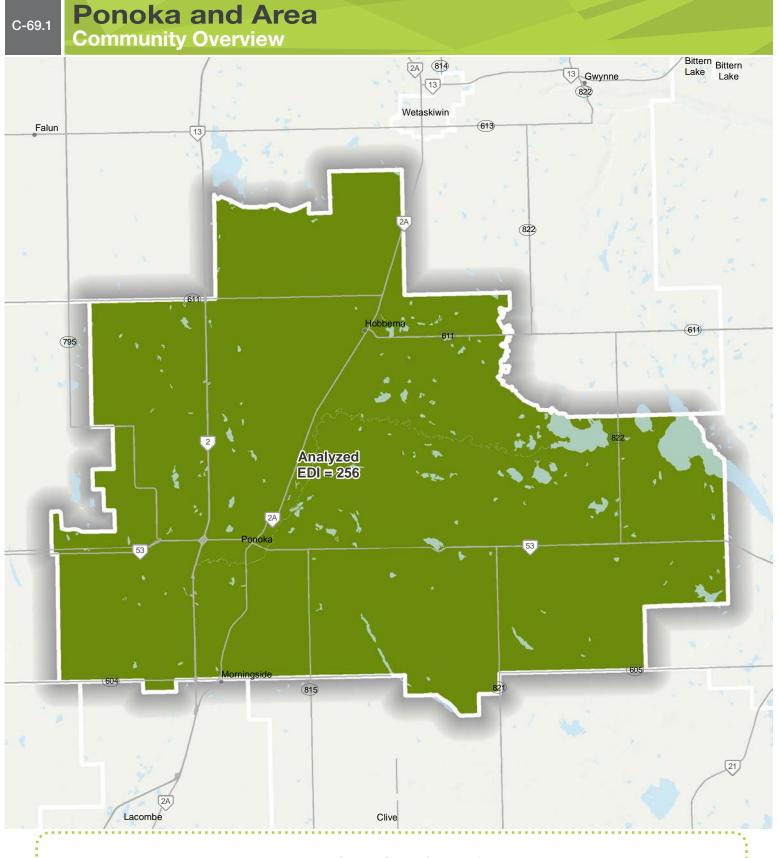


June 2014 (Updated)

# **Ponoka and Area**








Where subcommunities exist, letters (A, B, C, etc.) identify subcommunities; numbers show the number of EDIs analyzed for each subcommunity.



Please note: Percentages tend to be more representative when they are based on larger numbers.



# **Ponoka and Area**Additional Community Information

### **EDI Summary:**

Number of EDIs available: 292

Number of EDIs used in analysis:256

% of special needs: 4.8%

### Age at EDI completion and gender

	Age Groups —					
Gender	≤ 5yrs 2mos N (%)	5yrs 3mos - 5yrs 6mos N (%)	5yrs 7mos - 5yrs 10mos N (%)	> 5yrs 11mos N (%)	Total N (%)	
FN	7 (2.7%)	45 (17.6%)	51 (19.9%)	28 (10.9%)	131 (51.2%)	
MS	7 (2.7%)	45 (17.6%)	39 (15.2%)	34 (13.3%)	125 (48.8%)	
FMM	14 (5.5%)	90 (35.2%)	90 (35.2%)	62 (24.2%)	256 (100%)	

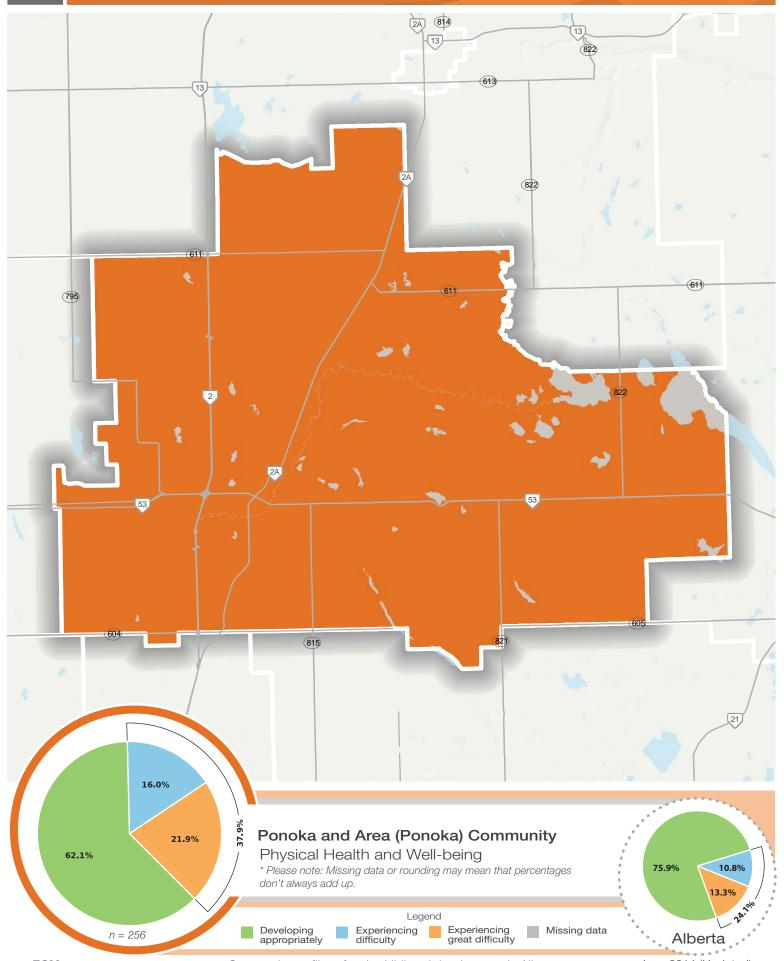
<sup>\*</sup> Please note: The total number of boys and girls in each category may not add up to an exact total because gender may not have been identifed in all questionnaires.

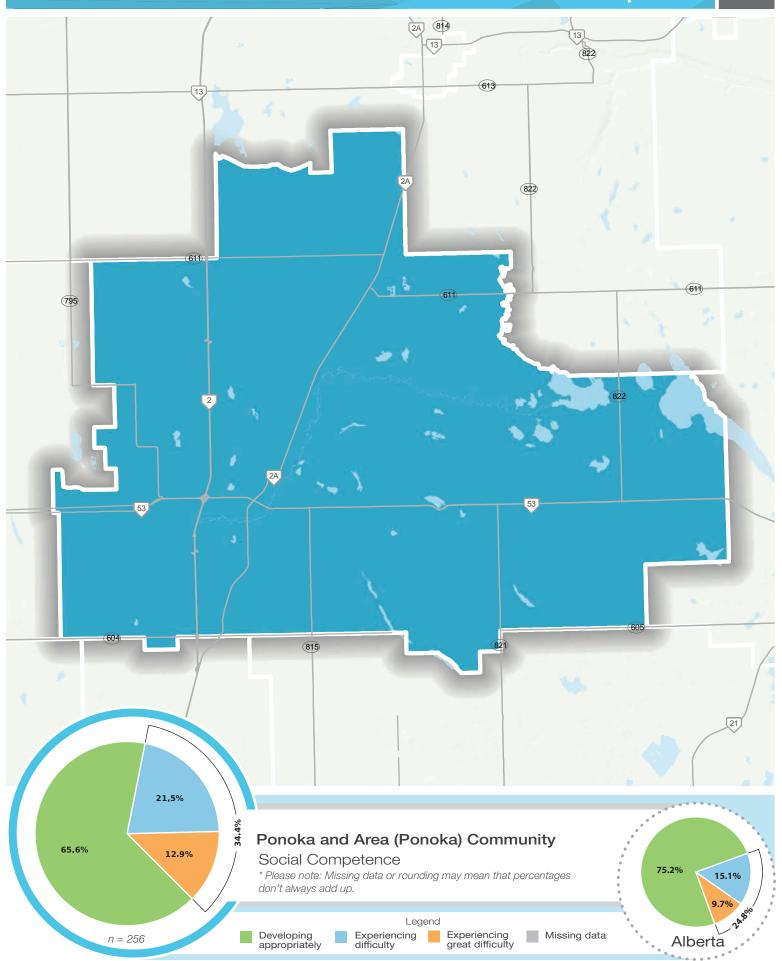
## Ponoka and Area (Ponoka) Demographics

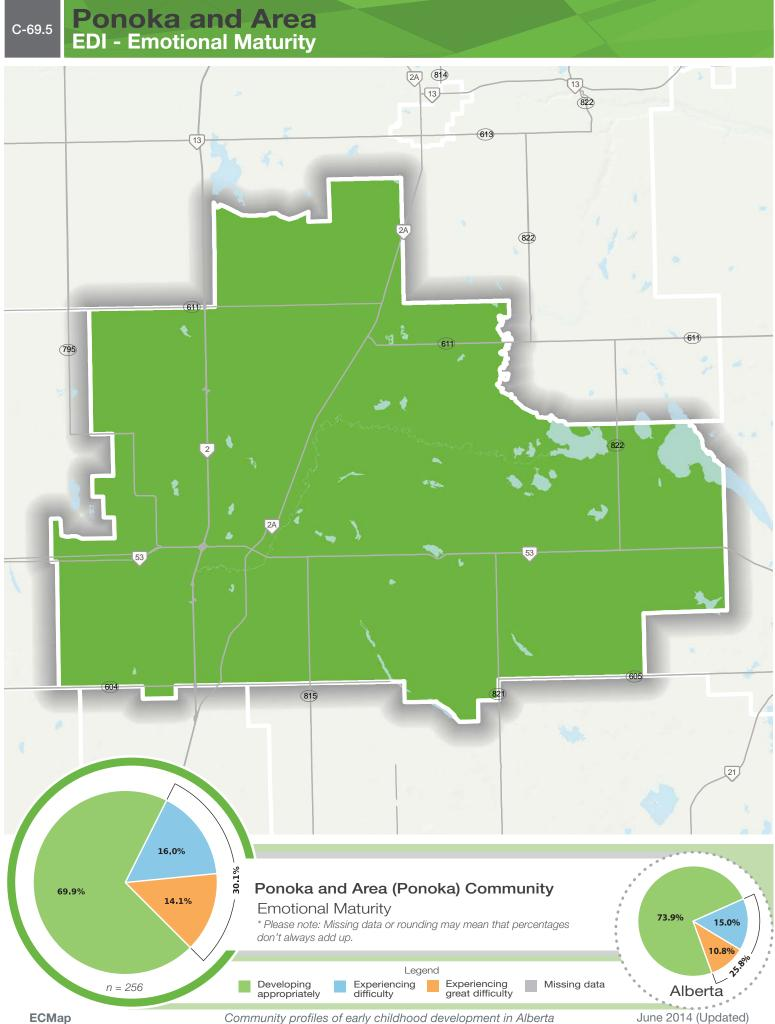
	Ponoka	Alberta		Ponoka	Alberta
Population	17,171	3,273,778	Unemployment rate	9.7%	4.4%
Children 0-4 years	1,490 (8.7%)	201,365 (6.2%)	Female labour force participation rate	58.1%	66.3%
Median income in 2005 of population 15 years and older	\$19,394.03	\$28,239.14	Percentage of residents with first language other than English/French	11.9%	16.8%
			Percentage of immigrants	7.3%	15.0%

Based on Statistics Canada 2006 census data, which provides the most recent reliable provincewide data.

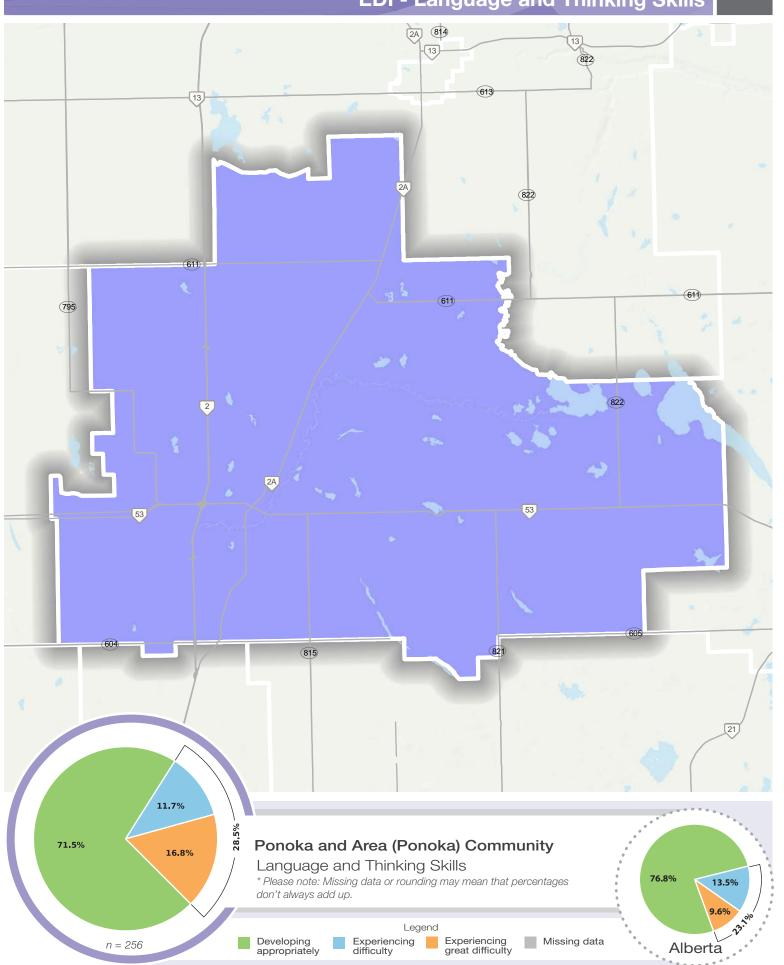
## Ponoka and Area EDI - Physical Health and Well-being



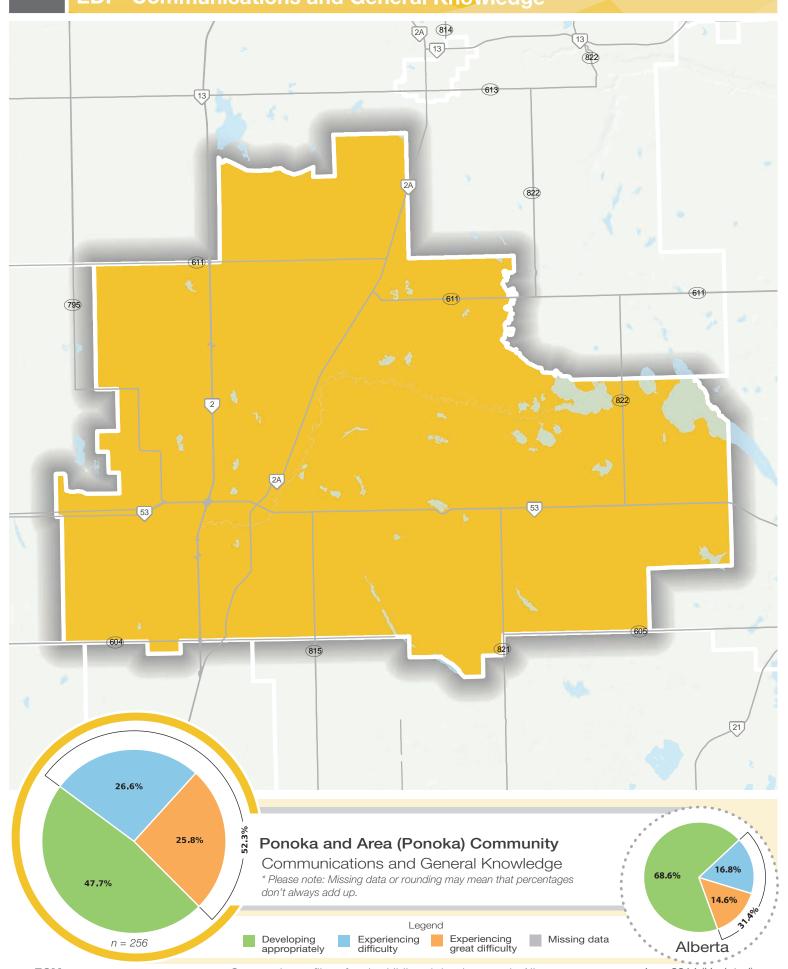




# Ponoka and Area EDI - Language and Thinking Skills

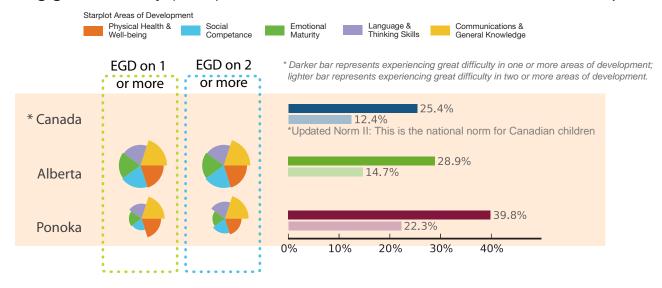


# Ponoka and Area EDI - Communications and General Knowledge



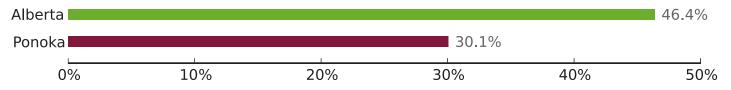
# Ponoka and Area EDI - Experiencing Great Difficulty

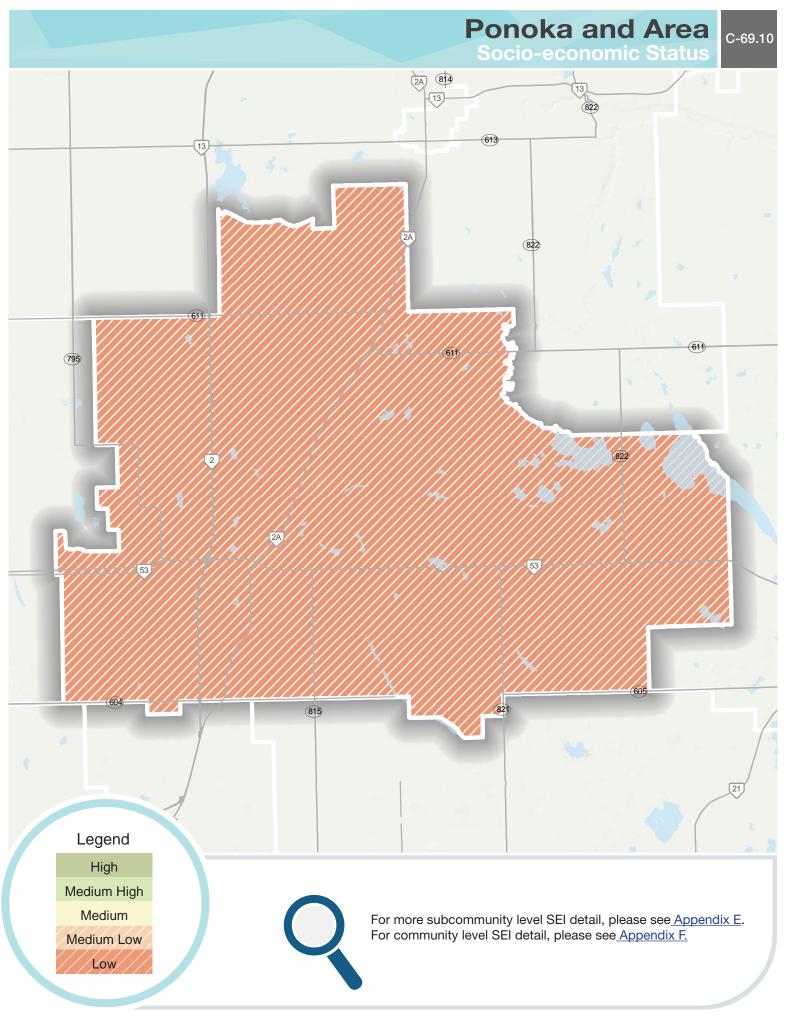
### Experiencing great difficulty (EGD) in one or more and two or more areas of development



### Developing appropriately in all areas of development

\* Please note: Canadian norm not available.





## Community resources summary

This is a list of the community resources accessed by the community both within and outside it's boundary as identified by coalitions using an ECMap template. Further research is being done on these resources.

# # of resources

mapped	Resource type	
9	Spiritual centre	
8	Playground	
4	Playschool/Preschool	
3	Other ECD asset	
2	Park or trail	
2	Recreation centre or community centre	
1	Food support	
1	Library	
1	Licensed day care centre	
1	Licensed family day homes	
1	Child- or family-serving agency or organization	
1	Community health centre or public health centre	
34	Total	

To see the community resource map for this community, please click <a href="here">here</a>. This map can also be found on the report USB stick. Please refer to the README.pdf file on the report USB stick for more information.