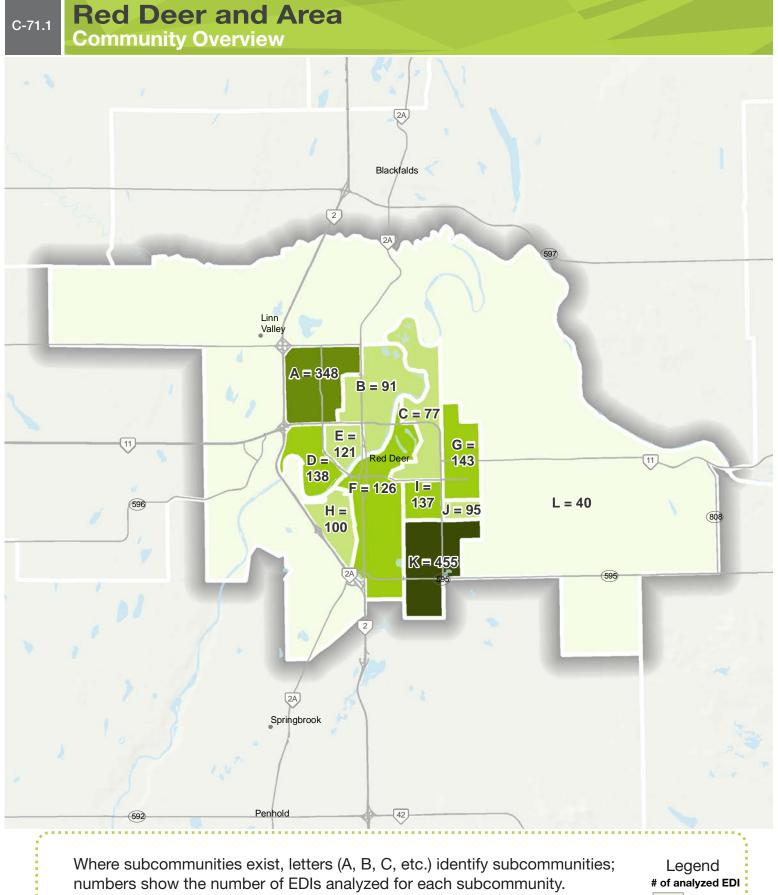


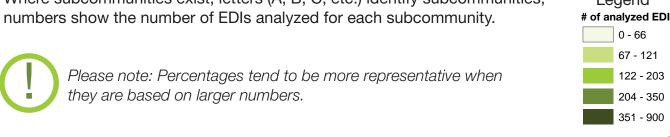
June 2014 (Updated)

# Red Deer and Area









# **Additional Community Information**

## **EDI Summary:**

Number of EDIs available: 2,164

Number of EDIs used in analysis: 1,871

% of special needs: 3.9%

### Age at EDI completion and gender

	Age Groups —						
Gender	≤ 5yrs 2mos N (%)	5yrs 3mos - 5yrs 6mos N (%)	5yrs 7mos - 5yrs 10mos N (%)	> 5yrs 11mos N (%)	Total N (%)		
F	71 (3.8%)	283 (15.1%)	329 (17.6%)	263 (14.1%)	946 (50.6%)		
MS	70 (3.7%)	302 (16.1%)	292 (15.6%)	261 (13.9%)	925 (49.4%)		
FYM	141 (7.5%)	585 (31.3%)	621 (33.2%)	524 (28.0%)	1,871 (100%)		

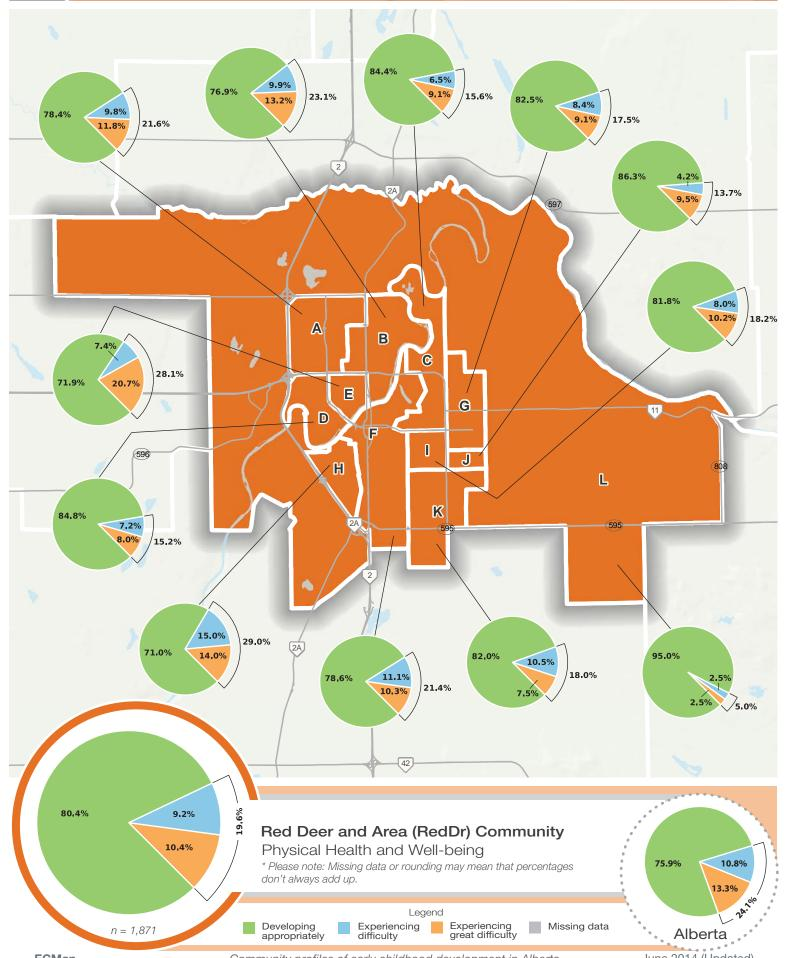
<sup>\*</sup> Please note: The total number of boys and girls in each category may not add up to an exact total because gender may not have been identifed in all questionnaires.

## Red Deer and Area (RedDr) Demographics

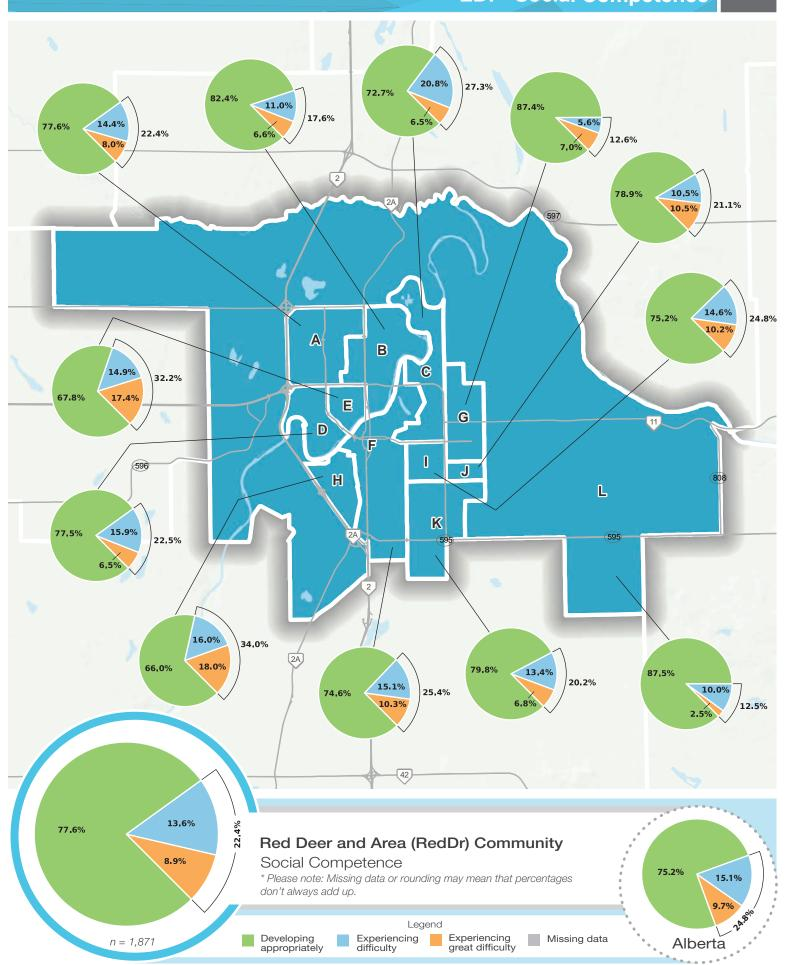
	RedDr	Alberta		RedDr	Alberta
Population	86,347	3,273,778	Unemployment rate	4.5%	4.4%
Children 0-4 years	5,210 (6.0%)	201,365 (6.2%)	Female labour force participation rate	69.7%	66.3%
Median income in 2005 of population 15 years and older	\$27,952.65	\$28,239.14	Percentage of residents with first language other than English/French	8.5%	16.8%
			Percentage of immigrants	8.8%	15.0%

Based on Statistics Canada 2006 census data, which provides the most recent reliable provincewide data.

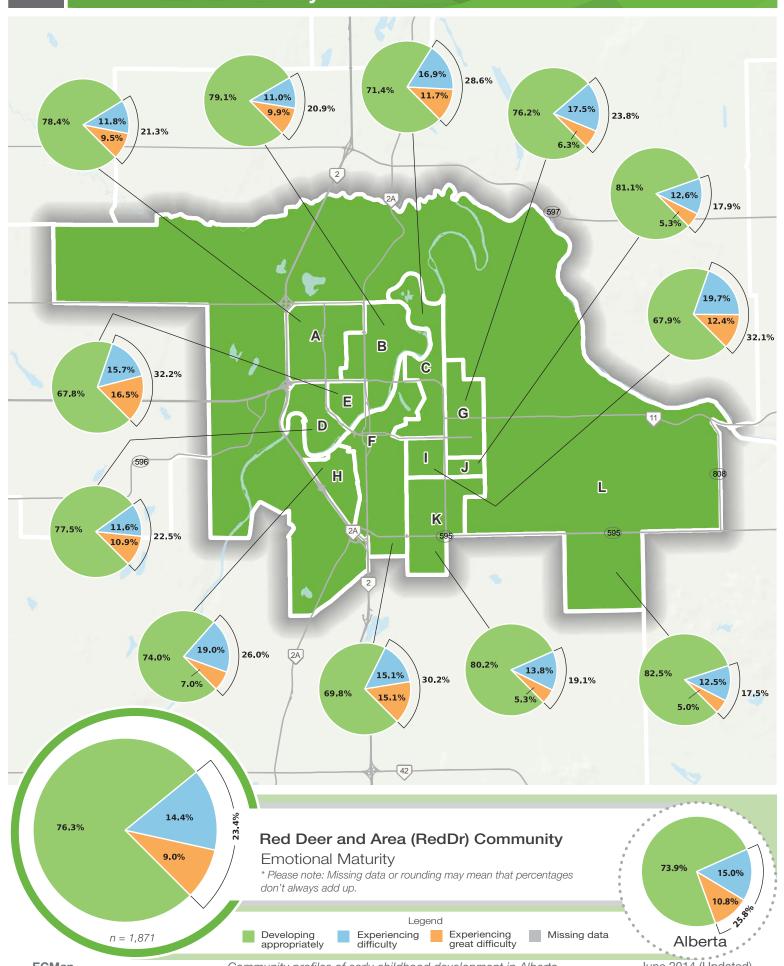
# Red Deer and Area EDI - Physical Health and Well-being



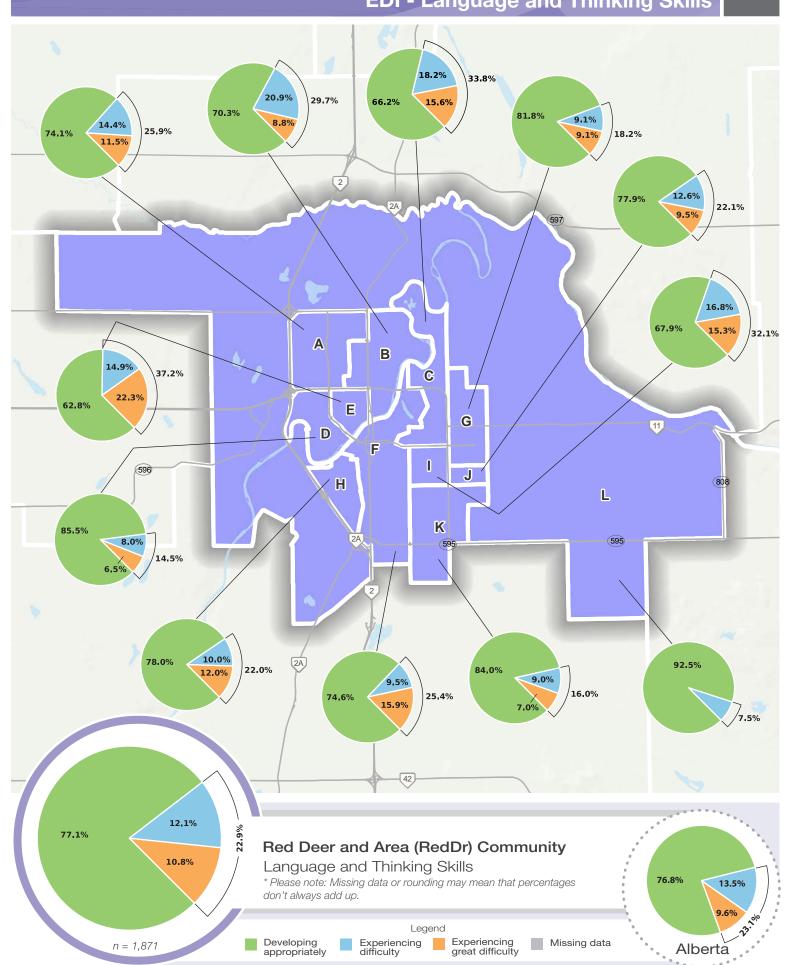
# Red Deer and Area EDI - Social Competence



# Red Deer and Area EDI - Emotional Maturity

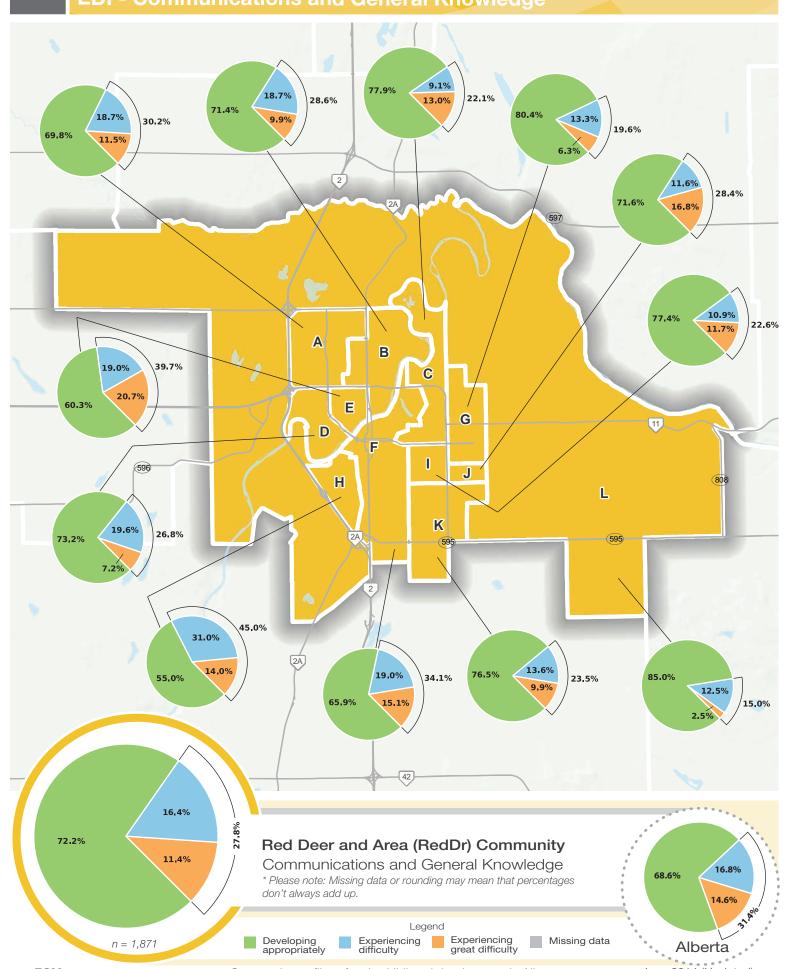


Red Deer and Area EDI - Language and Thinking Skills



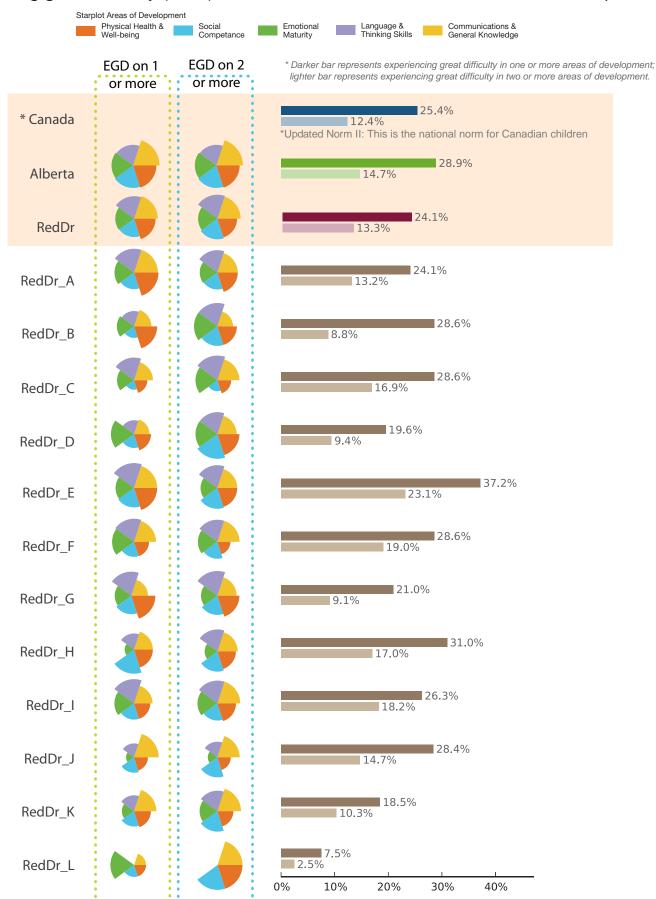
# **Red Deer and Area**

# **EDI - Communications and General Knowledge**



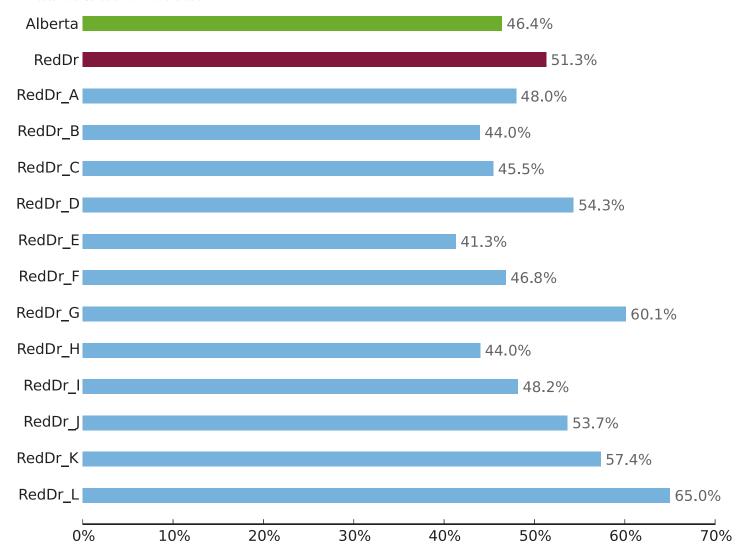
# Red Deer and Area EDI - Experiencing Great Difficulty

#### Experiencing great difficulty (EGD) in one or more and two or more areas of development



#### Developing appropriately in all areas of development

\* Please note: Canadian norm not available.



Low

## Community resources summary

This is a list of the community resources accessed by the community both within and outside it's boundary as identified by coalitions using an ECMap template. Further research is being done on these resources.

## # of

#### resources

mapped	Resource type		
193	Playground		
135	Park or trail		
47	Spiritual centre		
27	Schools		
18	Playschool/Preschool		
18	Community hall or community league facility		
16	Other early learning and care asset		
16	Physician office only		
15	Food support		
14	Recreation centre or community centre		
13	Licensed day care centre		
10	Other ECD parks; recreation; or community centre asset		
5	Other ECD arts; music and culture asset		
5	Cultural/ethnic group organization or facility		
4	Licensed family day homes		
4	Art gallery or museum		
4	Disability organizations		
3	Library		
3	Live performance space		
3	Other ECD asset		
3	Child- or family-serving agency or organization		
3	Community health centre or public health centre		
2	Other child- and family-serving asset		
2	Parent Link Centre		
2	Settlement agency or other immigrant/refugee/newcomer organization		
1	Hospital		
1	Housing support		
1	Organizations providing services primarily for women		
1	Other ECD health asset		
1	Child and Family Services Authority (CFSA)		
570	Total		

To see the community resource map for this community, please click <a href="here">here</a>. This map can also be found on the report USB stick. Please refer to the README.pdf file on the report USB stick for more information.