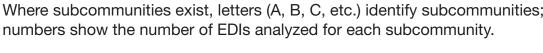


June 2014 (Updated)

## St. Albert









Please note: Percentages tend to be more representative when they are based on larger numbers.







## **EDI Summary:**

Number of EDIs available: 1,424

Number of EDIs used in analysis: 1,258

% of special needs: 2.5%

### Age at EDI completion and gender

	Age Groups —							
Gender	≤ 5yrs 2mos N (%)	5yrs 3mos - 5yrs 6mos N (%)	5yrs 7mos - 5yrs 10mos N (%)	> 5yrs 11mos N (%)	Total N (%)			
F	79 (6.3%)	199 (15.8%)	190 (15.1%)	126 (10.0%)	594 (47.2%)			
MS	64 (5.1%)	192 (15.3%)	234 (18.6%)	174 (13.8%)	664 (52.8%)			
FM	143 (11.4%)	391 (31.1%)	424 (33.7%)	300 (23.8%)	1,258 (100%)			

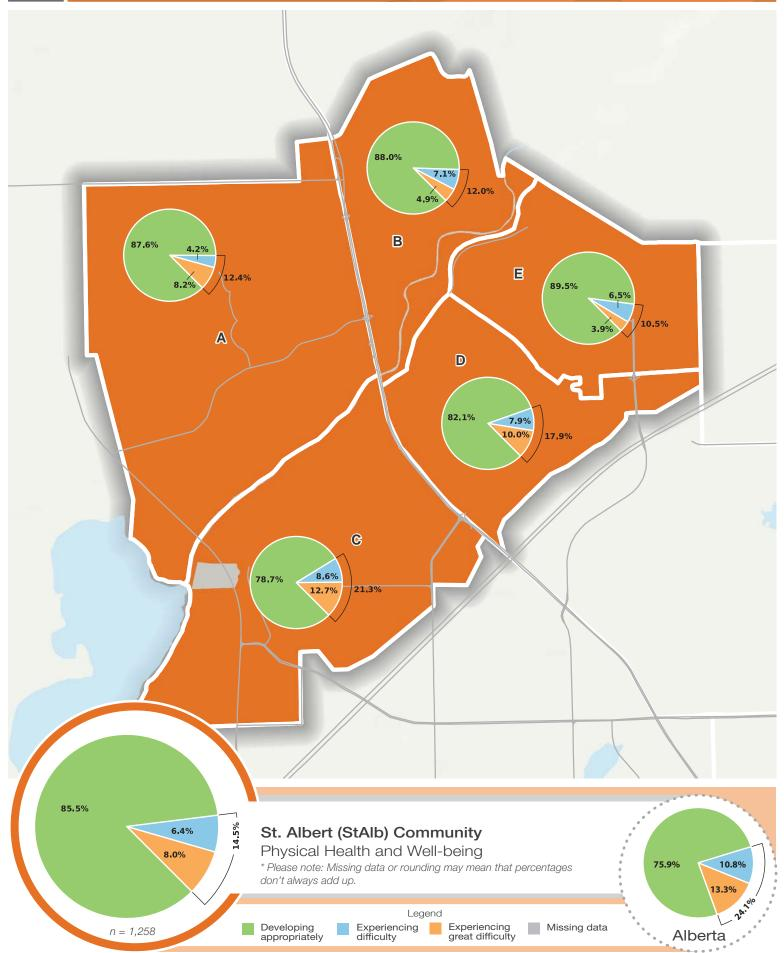
<sup>\*</sup> Please note: The total number of boys and girls in each category may not add up to an exact total because gender may not have been identifed in all questionnaires.

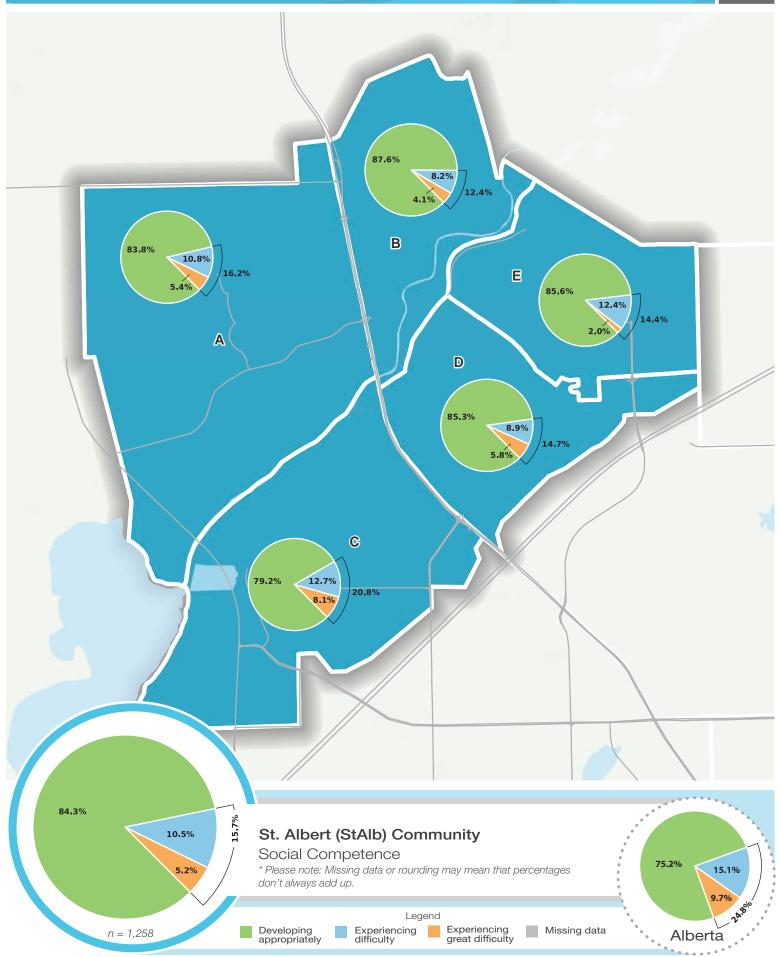
## St. Albert (StAlb) Demographics

	StAlb	Alberta		StAlb	Alberta
Population	57,719	3,273,778	Unemployment rate	3.8%	4.4%
Children 0-4 years	3,225 (5.6%)	201,365 (6.2%)	Female labour force participation rate	71.0%	66.3%
Median income in 2005 of population 15 years and older	\$36,526.81	\$28,239.14	Percentage of residents with first language other than English/French	7.9%	16.8%
			Percentage of immigrants	10.0%	15.0%

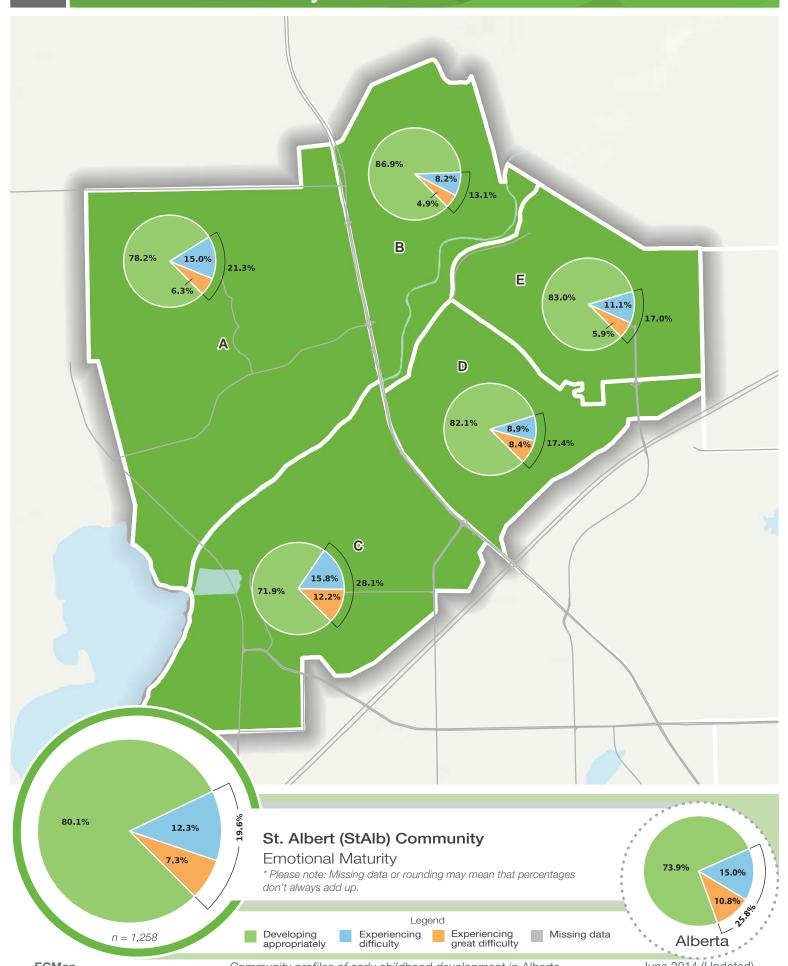
Based on Statistics Canada 2006 census data, which provides the most recent reliable provincewide data.

## St. Albert EDI - Physical Health and Well-being

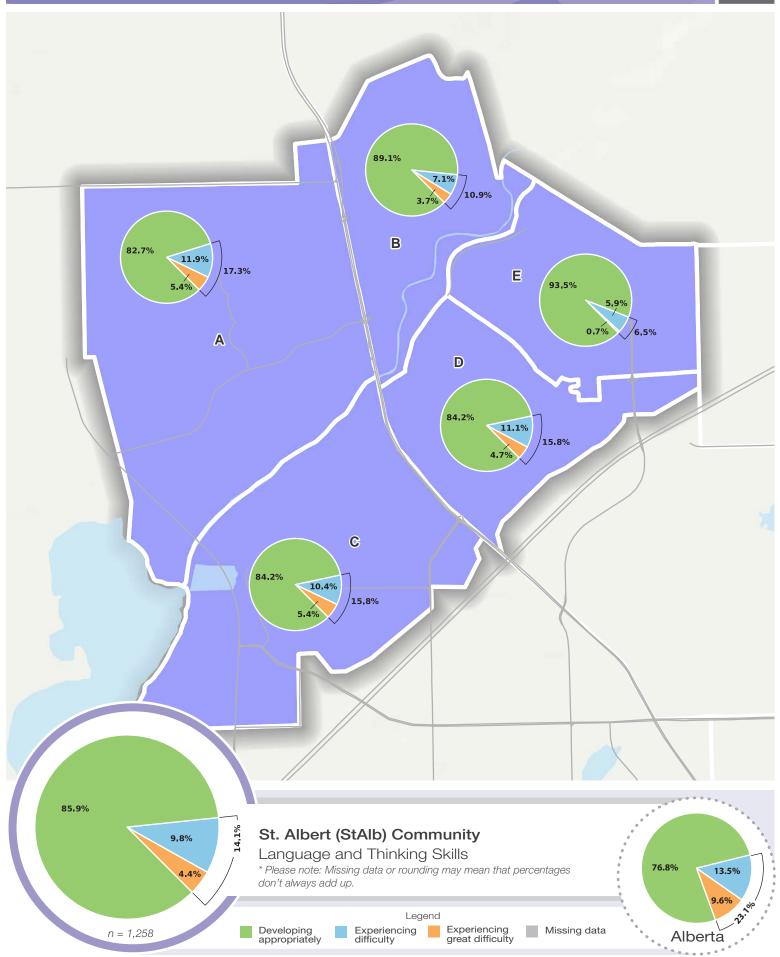




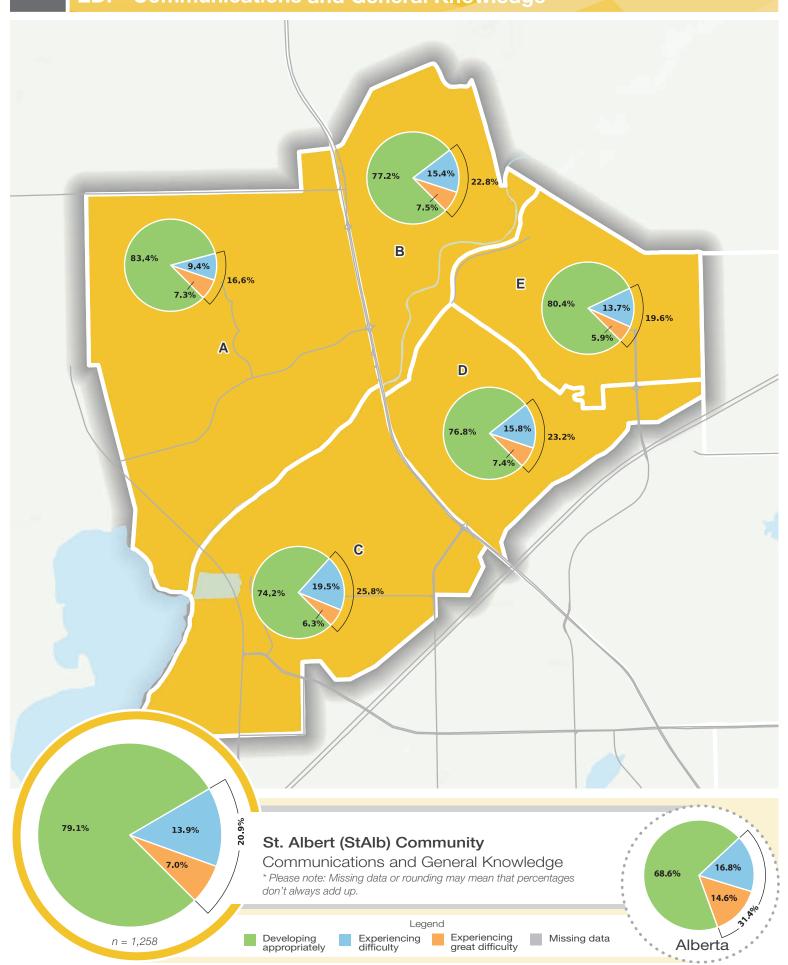
# St. Albert EDI - Emotional Maturity



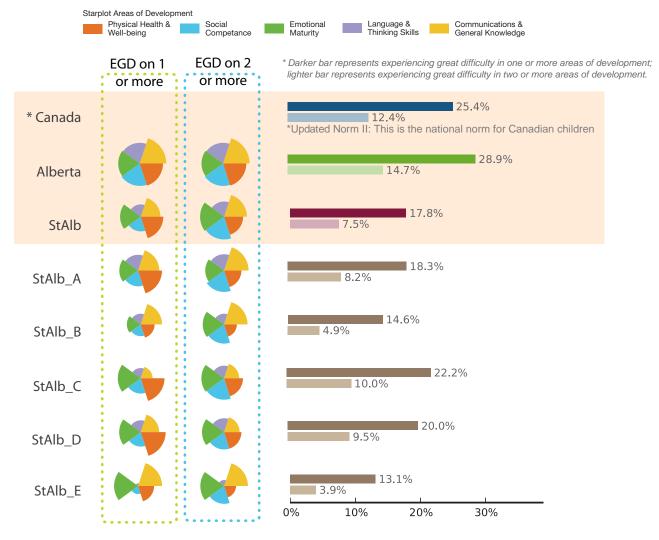
# St. Albert EDI - Language and Thinking Skills



# **St. Albert**EDI - Communications and General Knowledge

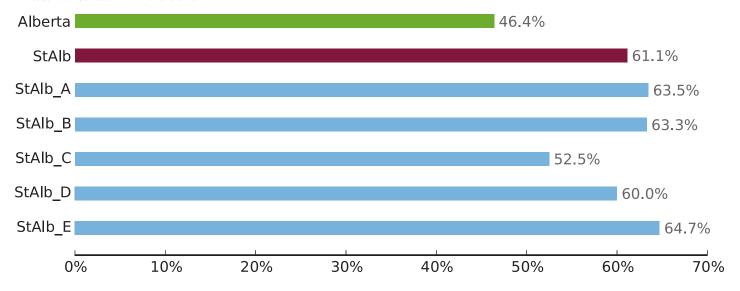


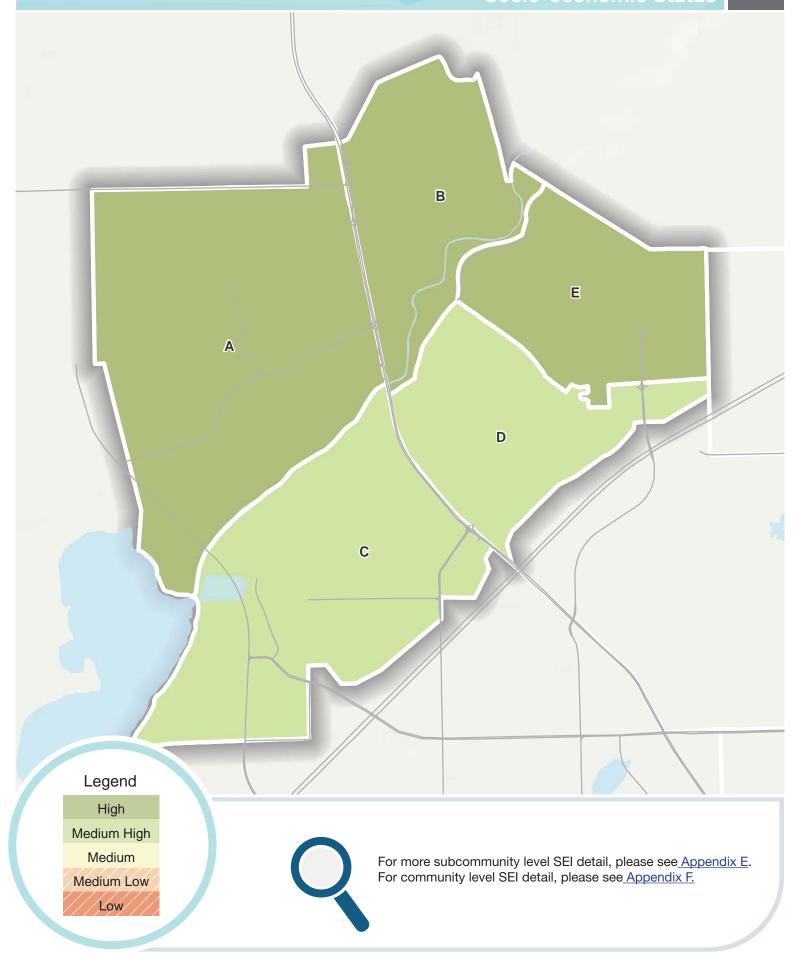
### Experiencing great difficulty (EGD) in one or more and two or more areas of development



### Developing appropriately in all areas of development

\* Please note: Canadian norm not available.





## Community resources summary

This is a list of the community resources accessed by the community both within and outside it's boundary as identified by coalitions using an ECMap template. Further research is being done on these resources.

## # of resources

mapped	Resource type		
65	Park or trail		
51	Spiritual centre		
45	Other ECD parks; recreation; or community centre asset		
41	Other early learning and care asset		
41	Schools		
30	Community health centre or public health centre		
21	Playschool/Preschool		
19	Licensed day care centre		
17	Playground		
11	Head Start/Pre-Kindergarten		
11	Community hall or community league facility		
9	Child- or family-serving agency or organization		
6	Library		
6	Other ECD asset		
6	Recreation centre or community centre		
2	Hospital		
1	Addiction services centre		
1	Food support		
1	Housing support		
1	Mental health services centre		
1	Nursery schools		
1	Other ECD health asset		
1	Other portable ECD asset		
1	Parent Link Centre		
1	Portable ECD religious or spiritual asset		
390	Total		

To see the community resource map for this community, please click <a href="here">here</a>. This map can also be found on the report USB stick. Please refer to the README.pdf file on the report USB stick for more information.