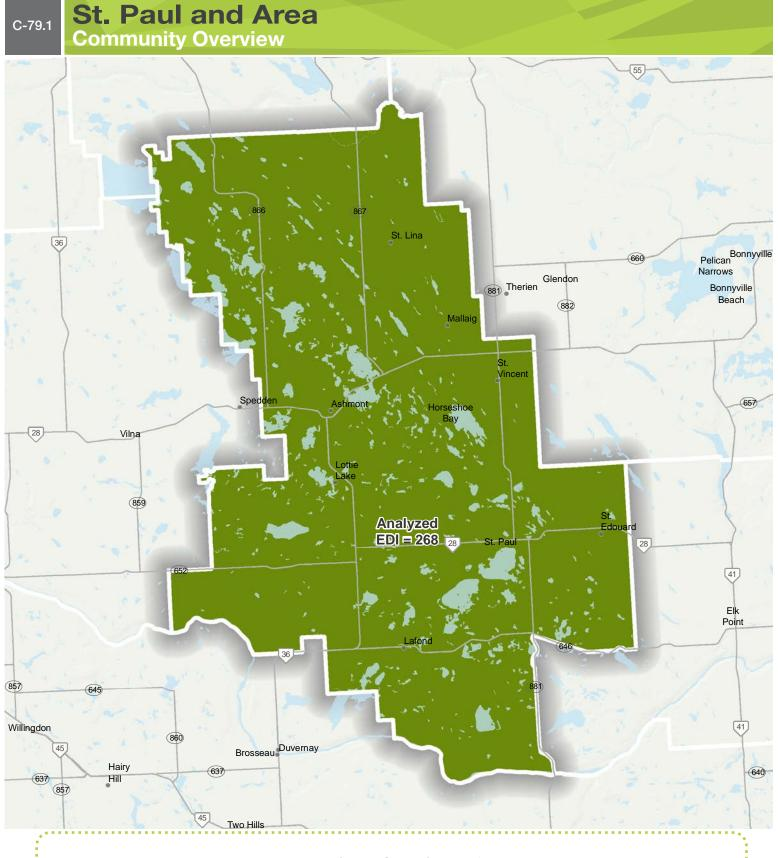


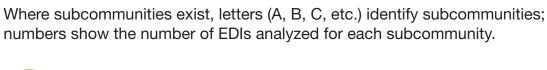
June 2014 (Updated)

## St. Paul and Area



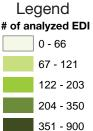








Please note: Percentages tend to be more representative when they are based on larger numbers.



## **St. Paul and Area** Additional Community Information

### **EDI Summary:**

Number of EDIs available: 357

Number of EDIs used in analysis:268

% of special needs: 5.3%

### Age at EDI completion and gender

	Age Groups —						
Gender	≤ 5yrs 2mos N (%)	5yrs 3mos - 5yrs 6mos N (%)	5yrs 7mos - 5yrs 10mos N (%)	> 5yrs 11mos N (%)	Total N (%)		
Fy	22 (8.2%)	42 (15.7%)	42 (15.7%)	30 (11.2%)	136 (50.7%)		
M	11 (4.1%)	42 (15.7%)	39 (14.6%)	40 (14.9%)	132 (49.3%)		
FYM	33 (12.3%)	84 (31.3%)	81 (30.2%)	70 (26.1%)	268 (100%)		

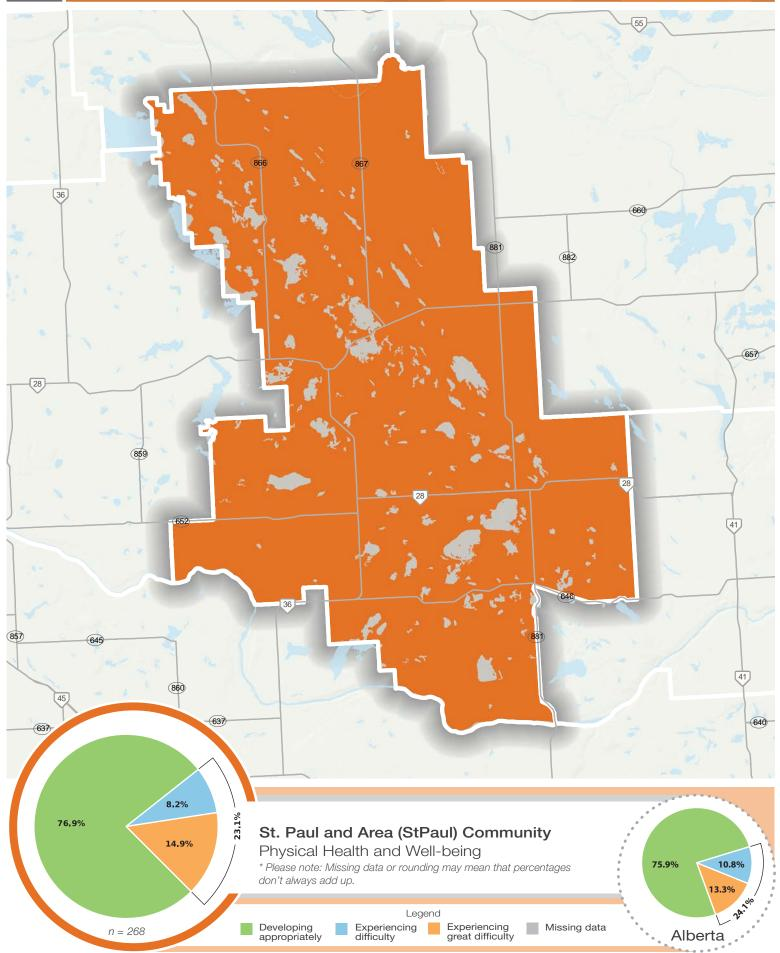
<sup>\*</sup> Please note: The total number of boys and girls in each category may not add up to an exact total because gender may not have been identifed in all questionnaires.

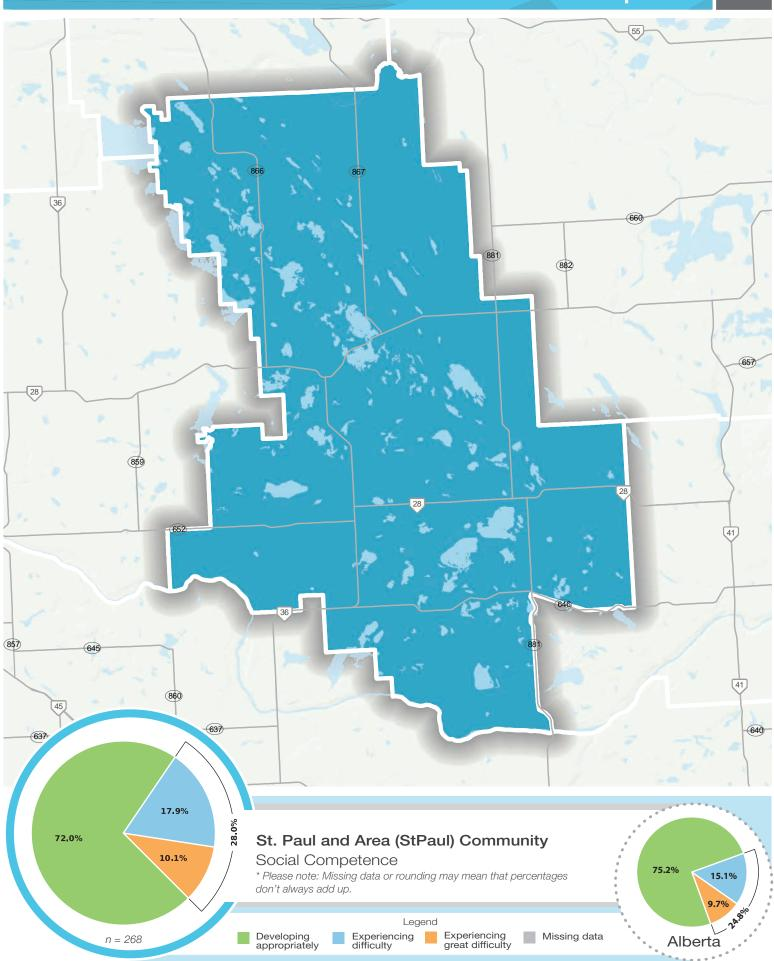
### St. Paul and Area (StPaul) Demographics

	StPaul	Alberta		StPaul	Alberta
Population	10,915	3,273,778	Unemployment rate	4.9%	4.4%
Children 0-4 years	760 (7.0%)	201,365 (6.2%)	Female labour force participation rate	63.2%	66.3%
Median income in 2005 of population 15 years and older	\$21,549.00	\$28,239.14	Percentage of residents with first language other than English/French	12.4%	16.8%
			Percentage of immigrants	3.9%	15.0%

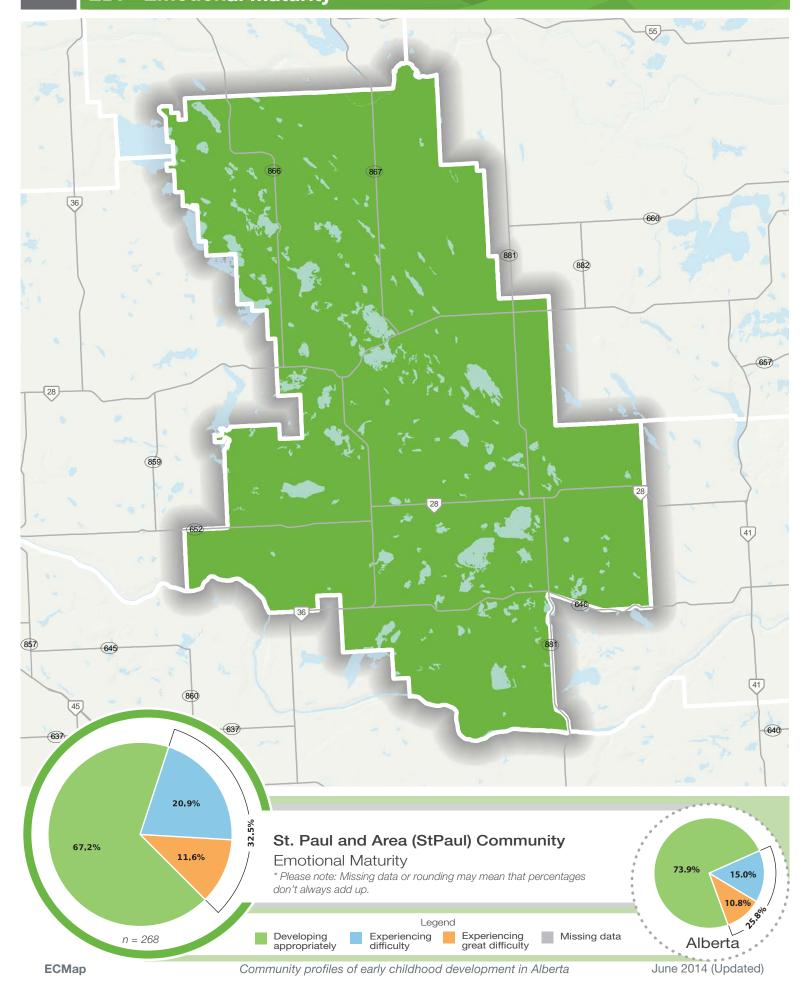
Based on Statistics Canada 2006 census data, which provides the most recent reliable provincewide data.

# St. Paul and Area EDI - Physical Health and Well-being

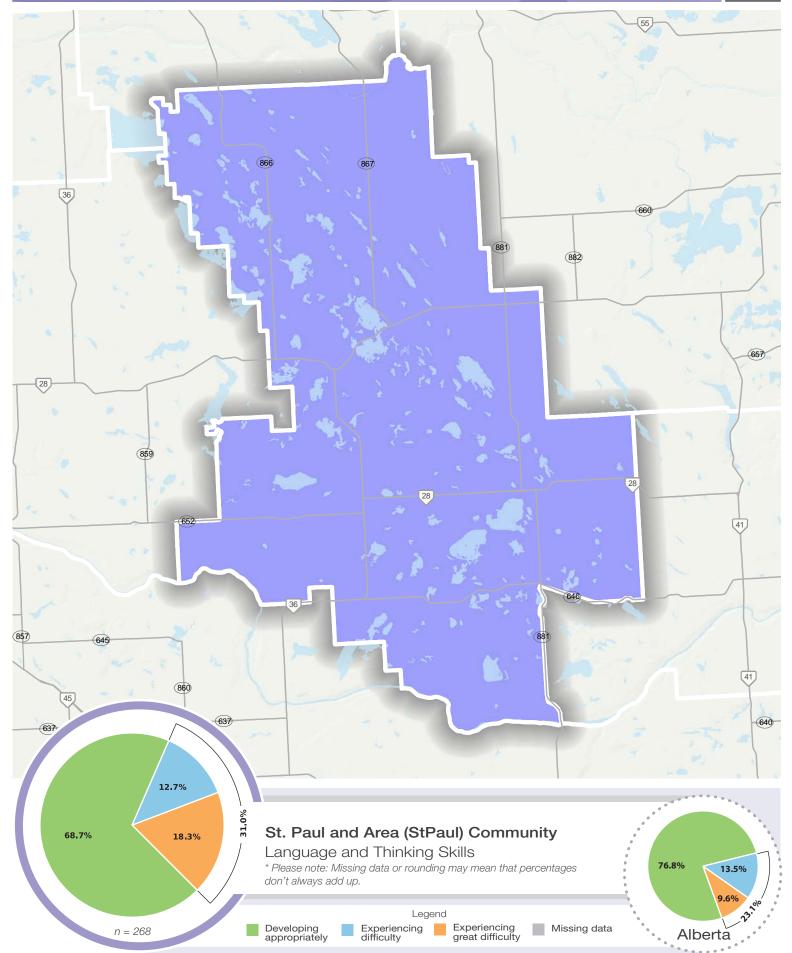




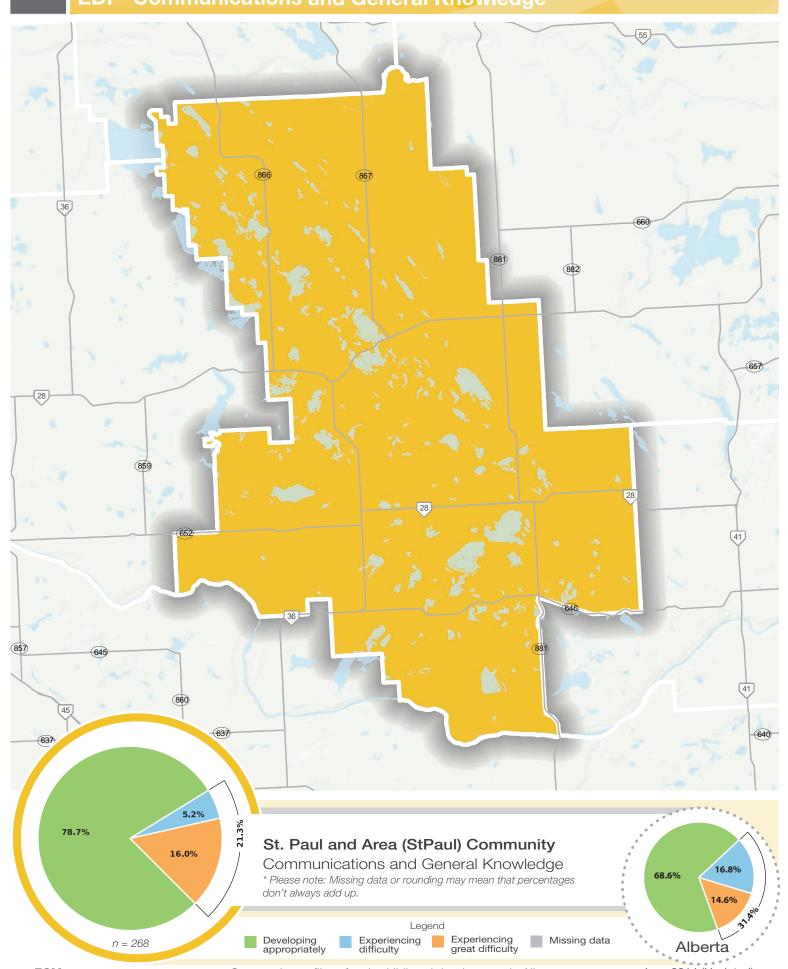
# St. Paul and Area EDI - Emotional Maturity



## St. Paul and Area EDI - Language and Thinking Skills

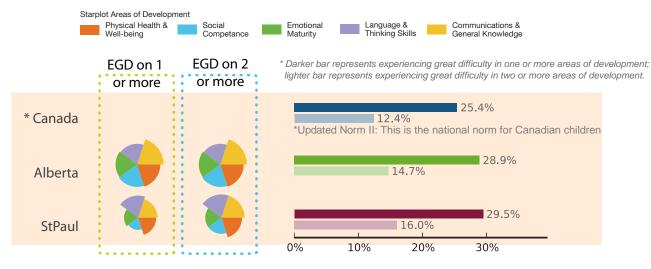


# St. Paul and Area EDI - Communications and General Knowledge



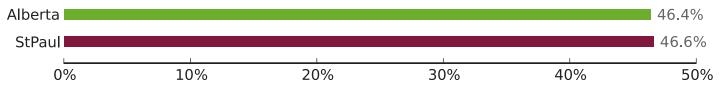
# St. Paul and Area EDI - Experiencing Great Difficulty

### Experiencing great difficulty (EGD) in one or more and two or more areas of development



### Developing appropriately in all areas of development

\* Please note: Canadian norm not available.



### Community resources summary

This is a list of the community resources accessed by the community both within and outside it's boundary as identified by coalitions using an ECMap template. Further research is being done on these resources.

## # of resources

monned	December home
mapped	Resource type
65	Park or trail
51	Spiritual centre
45	Other ECD parks; recreation; or community centre asset
41	Other early learning and care asset
41	Schools
30	Community health centre or public health centre
21	Playschool/Preschool
19	Licensed day care centre
17	Playground
11	Head Start/Pre-Kindergarten
11	Community hall or community league facility
9	Child- or family-serving agency or organization
6	Library
6	Other ECD asset
6	Recreation centre or community centre
2	Hospital
1	Addiction services centre
1	Food support
1	Housing support
1	Mental health services centre
1	Nursery schools
1	Other ECD health asset
1	Other portable ECD asset
1	Parent Link Centre
1	Portable ECD religious or spiritual asset
390	Total

To see the community resource map for this community, please click <a href="here">here</a>. This map can also be found on the report USB stick. Please refer to the README.pdf file on the report USB stick for more information.