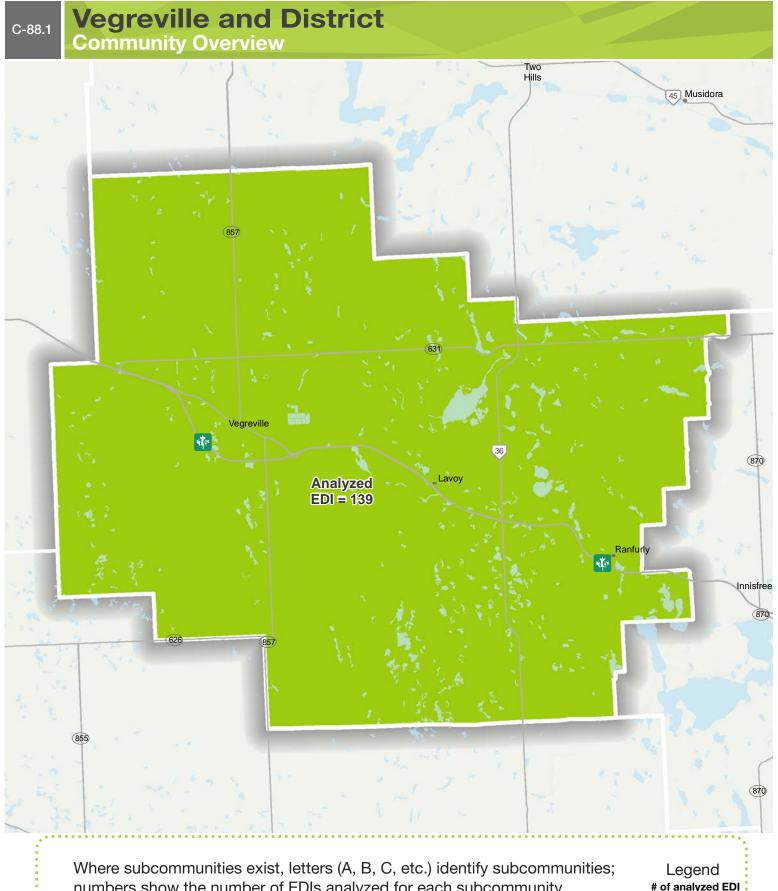


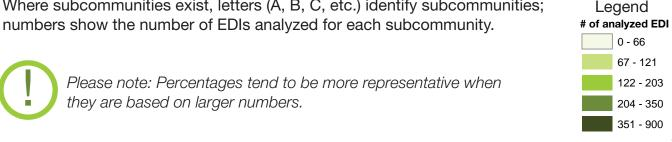
June 2014 (Updated)

## **Vegreville and District**









# **Vegreville and District Additional Community Information**

#### **EDI Summary:**

Number of EDIs available: 160

Number of EDIs used in analysis: 139

% of special needs: 1.9%

### Age at EDI completion and gender

	Age Groups —							
Gender	≤ 5yrs 2mos N (%)	5yrs 3mos - 5yrs 6mos N (%)	5yrs 7mos - 5yrs 10mos N (%)	> 5yrs 11mos N (%)	Total N (%)			
FO	6 (4.3%)	25 (18.0%)	18 (12.9%)	16 (11.5%)	65 (46.8%)			
M	3 (2.2%)	25 (18.0%)	17 (12.2%)	29 (20.9%)	74 (53.2%)			
FYMA	9 (6.5%)	50 (36.0%)	35 (25.2%)	45 (32.4%)	139 (100%)			

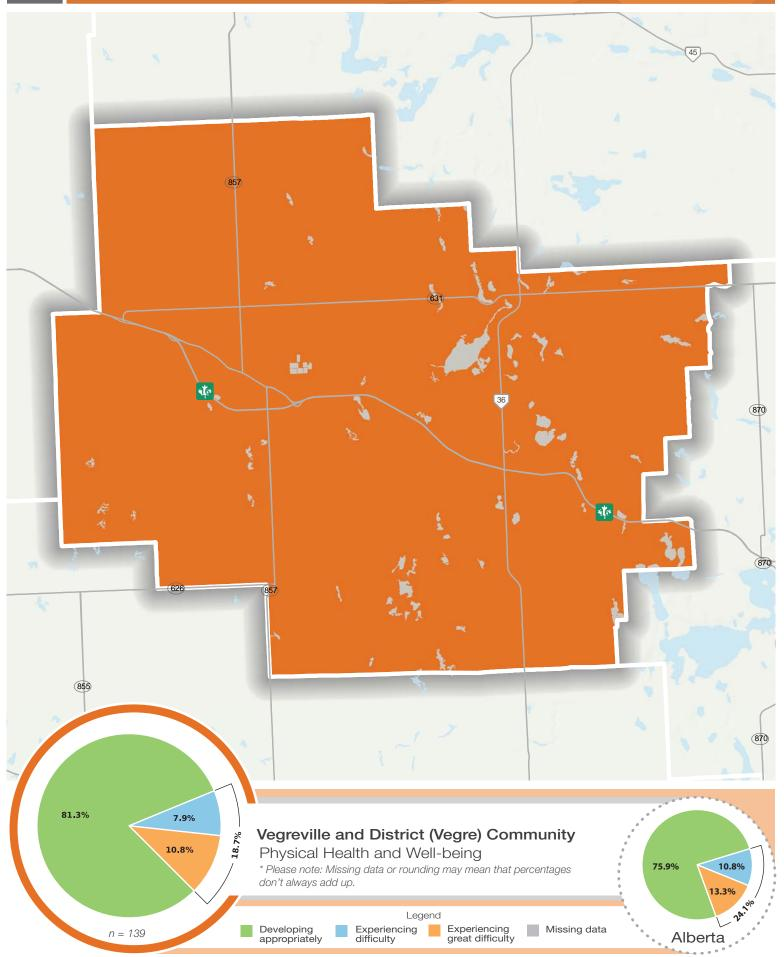
<sup>\*</sup> Please note: The total number of boys and girls in each category may not add up to an exact total because gender may not have been identifed in all questionnaires.

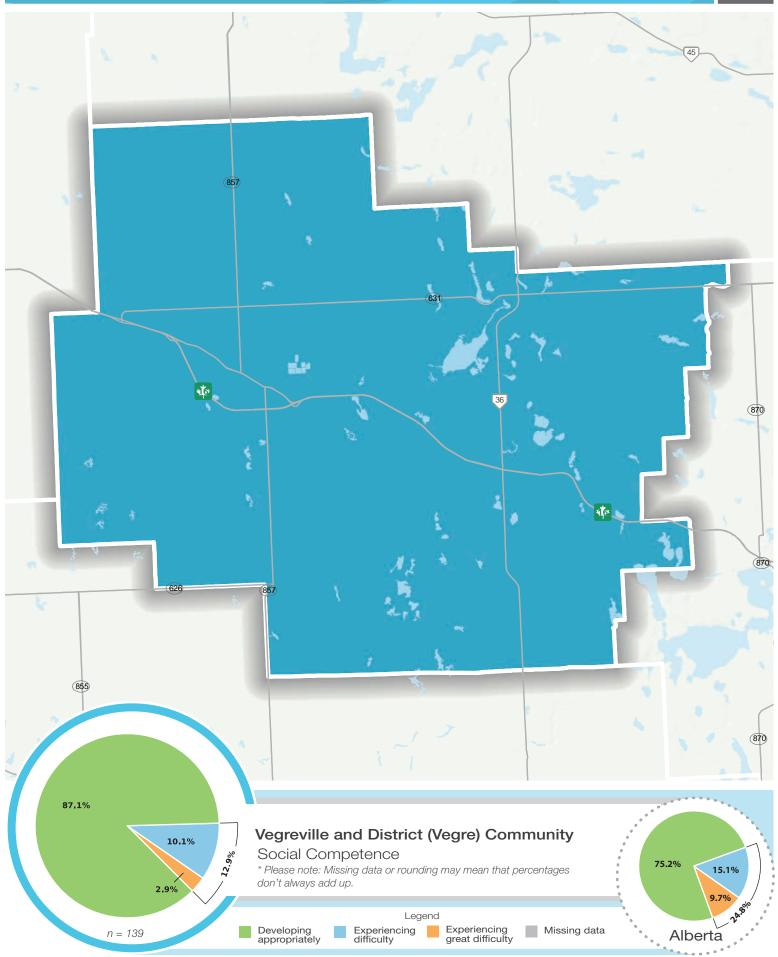
### **Vegreville and District (Vegre) Demographics**

	Vegre	Alberta		Vegre	Alberta
Population	7,427	3,273,778	Unemployment rate	4.2%	4.4%
Children 0-4 years	390 (5.3%)	201,365 (6.2%)	Female labour force participation rate	58.3%	66.3%
Median income in 2005 of population 15 years and older	\$25,639.00	\$28,239.14	Percentage of residents with first language other than English/French	20.2%	16.8%
			Percentage of immigrants	6.0%	15.0%

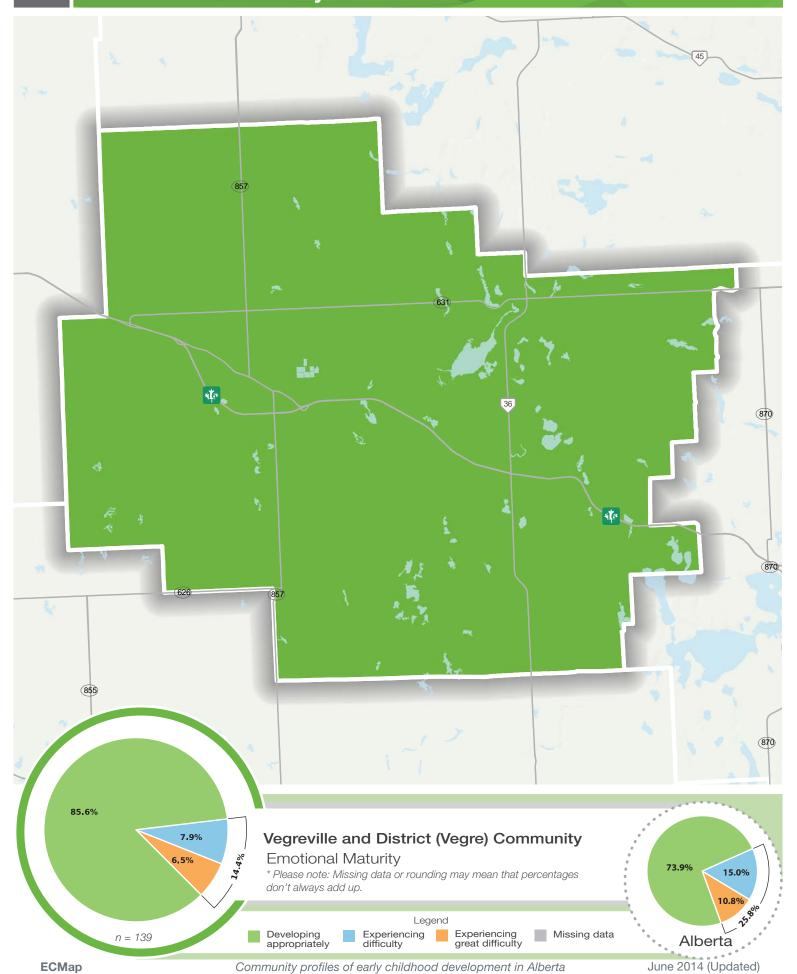
Based on Statistics Canada 2006 census data, which provides the most recent reliable provincewide data.

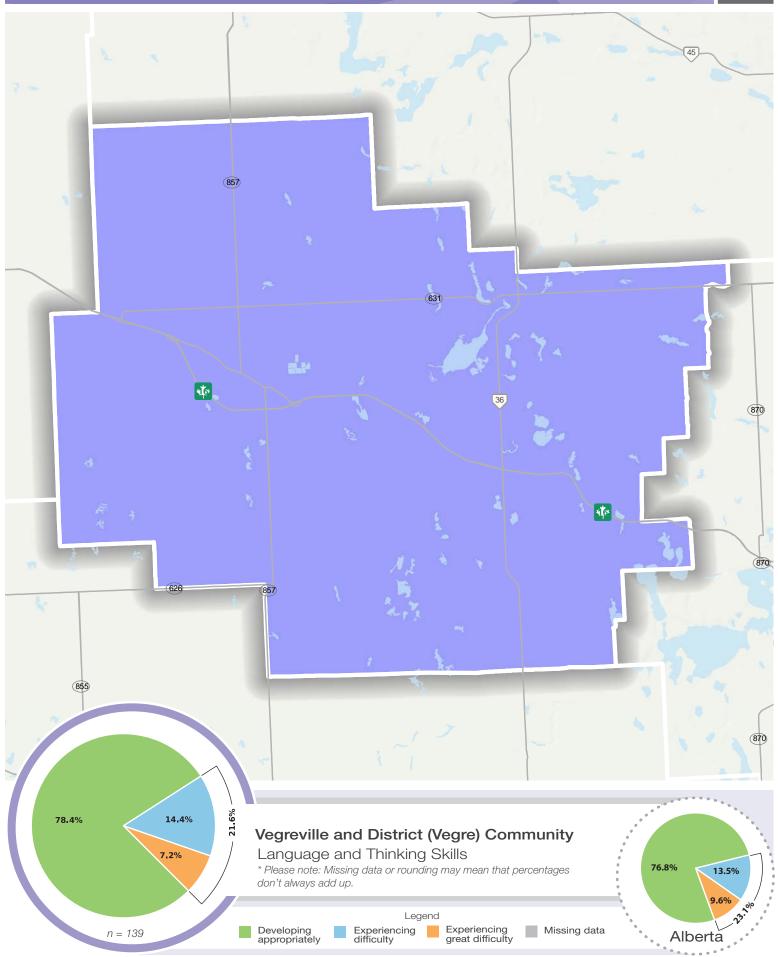
# **Vegreville and District EDI - Physical Health and Well-being**



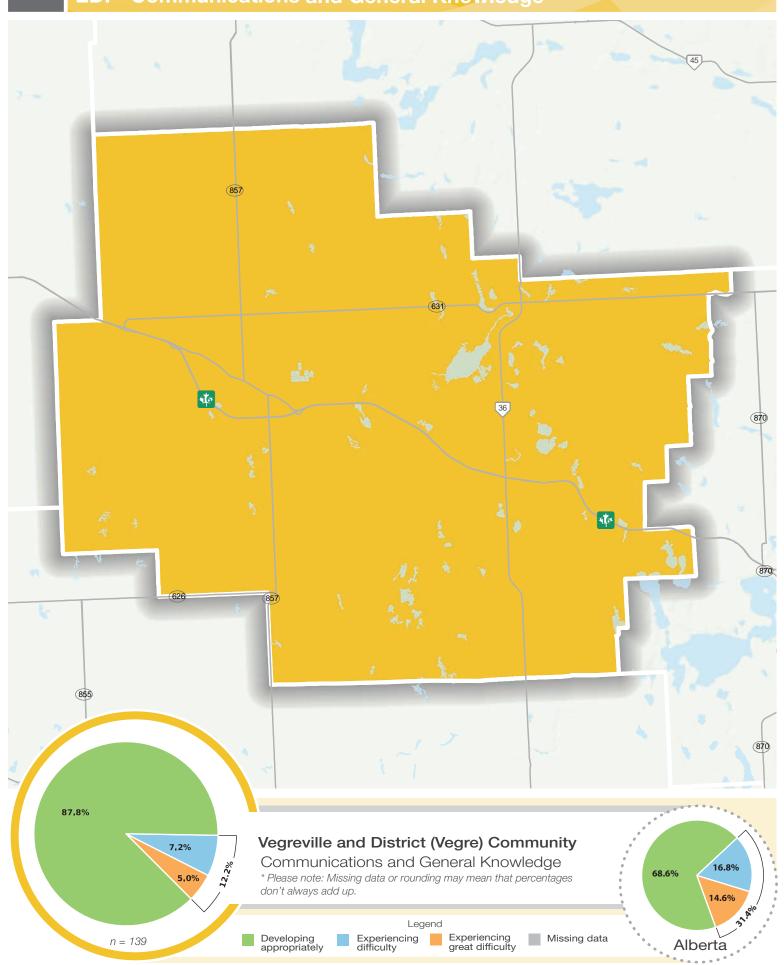


# Vegreville and District EDI - Emotional Maturity



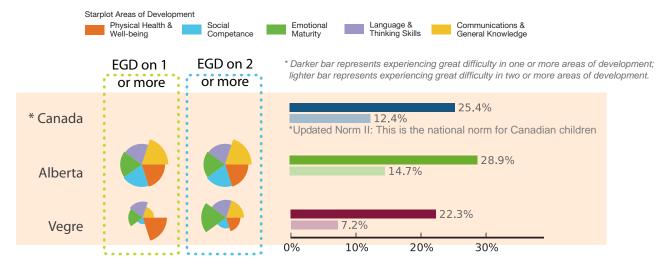


**Vegreville and District EDI - Communications and General Knowledge** 



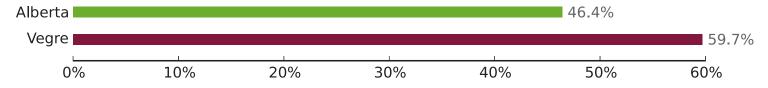
# Vegreville and District EDI - Experiencing Great Difficulty

#### Experiencing great difficulty (EGD) in one or more and two or more areas of development



#### Developing appropriately in all areas of development

\* Please note: Canadian norm not available.



### C-88.11

### **Vegreville and District**

### **Community Resources**

### Community resources summary

This is a list of the community resources accessed by the community both within and outside it's boundary as identified by coalitions using an ECMap template. Further research is being done on these resources.

### # of resources

mapped	Resource type	
21	Other ECD parks; recreation; or community centre asset	
12	Spiritual centre	
11	Other medical practitioner office	
9	Park or trail	
7	Playground	
5	Recreation centre or community centre	
3	Child- or family-serving agency or organization	
3	Portable ECD arts; music and culture asset	
3	Community hall or community league facility	
3	Schools	
1	Food support	
1	Hospital	
1	Library	
1	Licensed day care centre	
1	Licensed family day homes	
1	Art gallery or museum	
1	Low income/poverty family support	
1	Nursery schools	
1	Other ECD arts; music and culture asset	
1	Other ECD asset	
1	Other ECD health asset	
1	Other child- and family-serving asset	
1	Parent Link Centre	
1	Physician office only	
1	Playschool/Preschool	
1	Portable ECD parks; recreation or community centre asset	
1	Community health centre or public health centre	
1	Disability organizations	
95	Total	

To see the community resource map for this community, please click <a href="here">here</a>. This map can also be found on the report USB stick. Please refer to the README.pdf file on the report USB stick for more information.