June 2014 (Updated)

West Grande Prairie County

Albertan Government

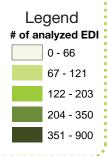


ECMap Early Child Development Mapping Project Alberta

West Grande Prairie County Community Overview

(731) Woking 677) Demmitt Valhalla Centre a Gla Sexsmith Hythe Goodfare 43 Clairmont Analyzed EDI = 256 Beave (43) 43 Huallen Grande Wembley Prairie Dimsdale Wedgewood 668 Landry Heights Grovedale 666 40

Where subcommunities exist, letters (A, B, C, etc.) identify subcommunities; numbers show the number of EDIs analyzed for each subcommunity.





Please note: Percentages tend to be more representative when they are based on larger numbers.

ECMap

EDI Summary:

Number of EDIs available: 307 Number of EDIs used in analysis:256 % of special needs: 1.3%

Age at EDI completion and gender

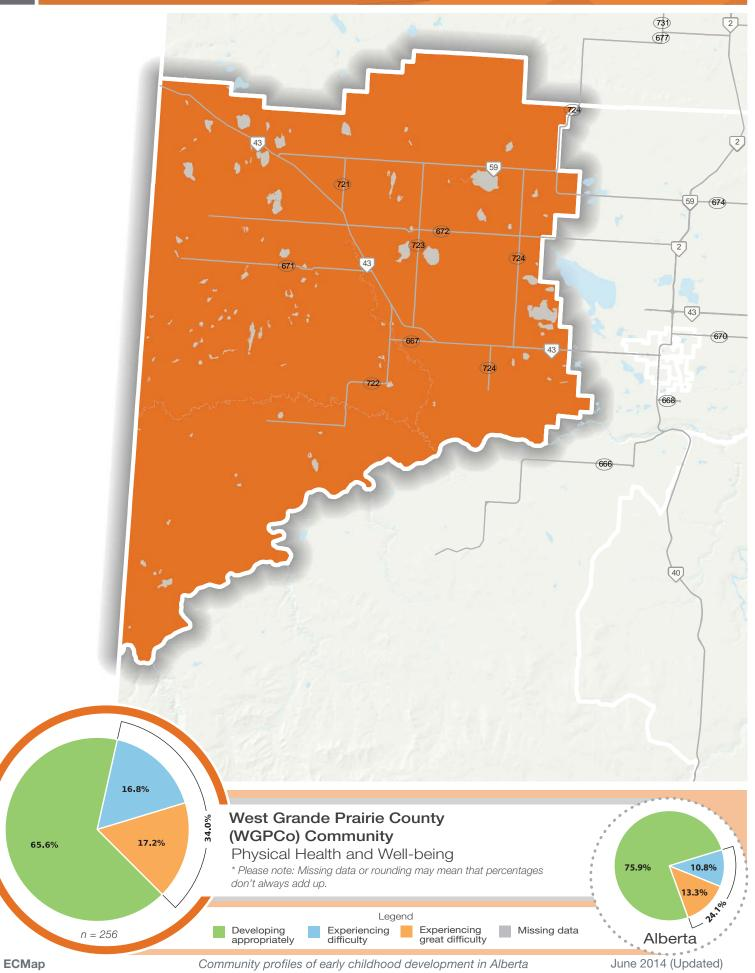
| | Age Groups | | | | | |
|--------|----------------------|-------------------------------------|---------------------------------|-----------------------|----------------|--|
| Gender | ≤ 5yrs 2mos N (%) | 5yrs 3mos - 5yrs 6mos N (%) | 5yrs 7mos - 5yrs 10mos N (%) | > 5yrs 11mos N (%) | Total N (%) | |
| FS | 15 (5.9%) | 29 (11.3%) | 47 (18.4%) | 34 (13.3%) | 125 (48.8%) | |
| MS | 14 (5.5%) | 33 (12.9%) | 47 (18.4%) | 37 (14.5%) | 131 (51.2%) | |
| FEMS | 29 (11.3%) | 62 (24.2%) | 94 (36.7%) | 71 (27.7%) | 256 (100%) | |
| | * Please note: The t | total number of boys and girls in e | each category may not add up to | an exact total | | |

* Please note: The total number of boys and girls in each category may not add up to an exact total because gender may not have been identifed in all questionnaires.

West Grande Prairie County (WGPCo) Demographics

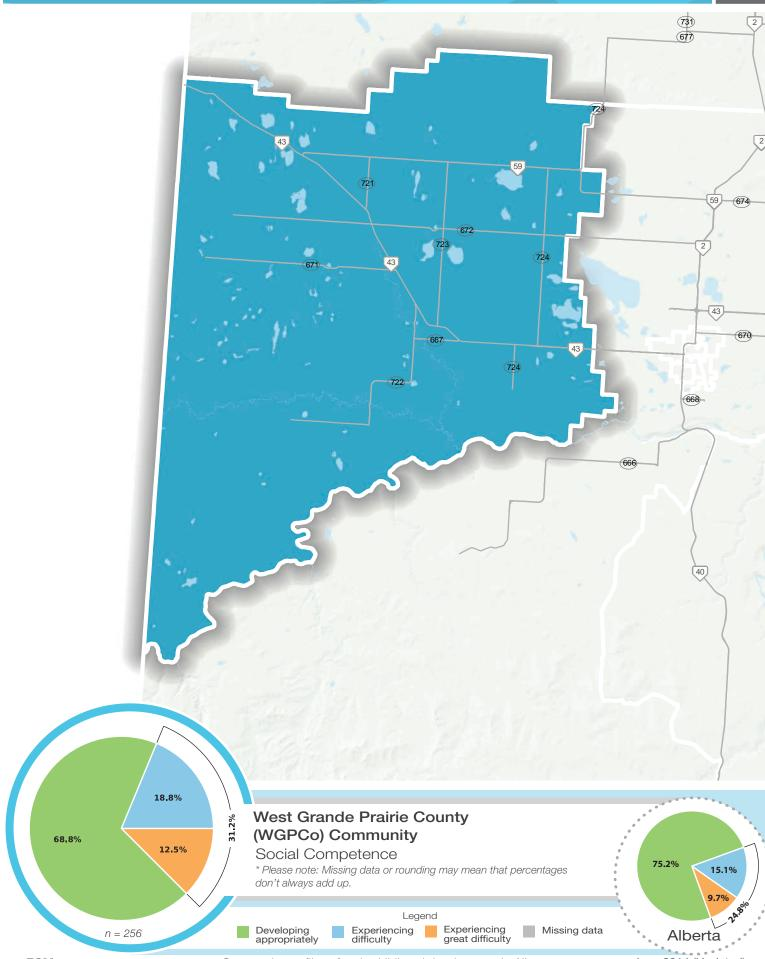
| | WGPCo | Alberta | | WGPCo | Alberta |
|---|-------------|----------------|---|-------|---------|
| Population | 10,555 | 3,273,778 | Unemployment rate | 6.1% | 4.4% |
| Children 0-4 years | 770 (7.3%) | 201,365 (6.2%) | Female labour force participation rate | 67.9% | 66.3% |
| Median income in 2005 of population 15 years and older | \$27,441.18 | \$28,239.14 | Percentage of residents with first language other than English/French | 9.2% | 16.8% |
| | | | Percentage of immigrants | 5.8% | 15.0% |
| Based on Statistics Canada 2006 census data, which provides the most recent reliable provincewide data. | | | | | |

West Grande Prairie County EDI - Physical Health and Well-being



West Grande Prairie County EDI - Social Competence

C-93.4

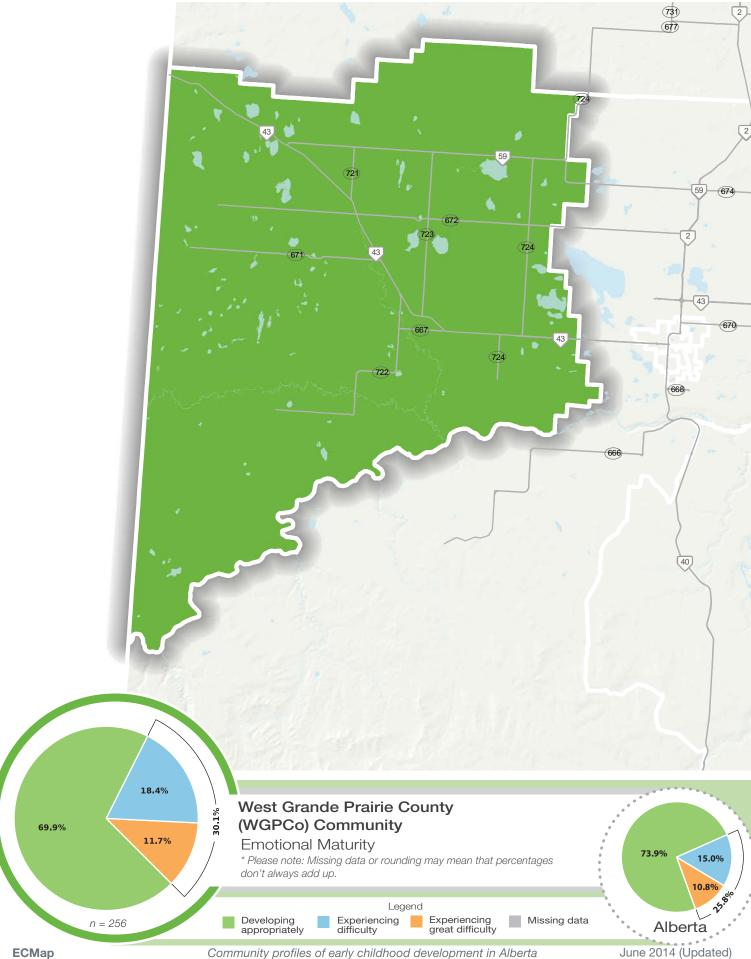


ЕСМар

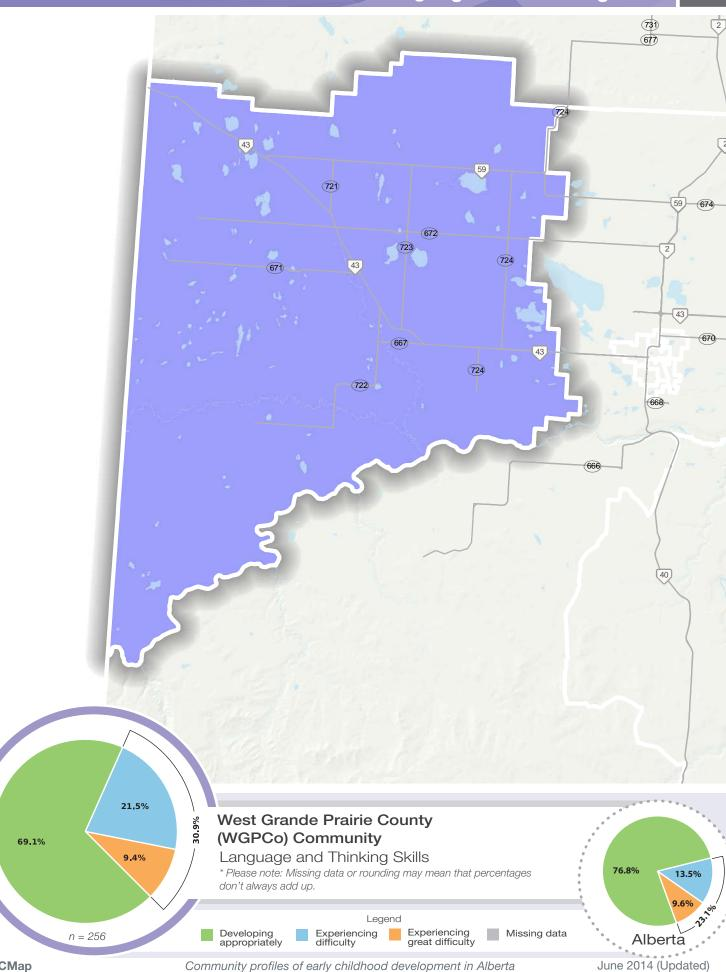
Community profiles of early childhood development in Alberta

June 2014 (Updated)

West Grande Prairie County EDI - Emotional Maturity C-93.5

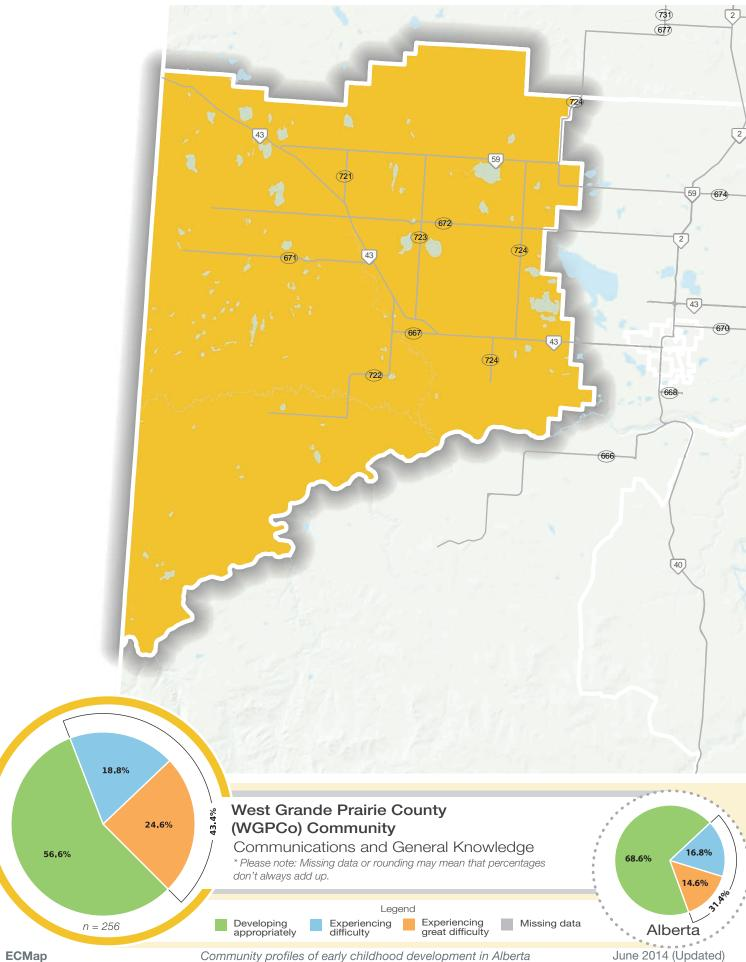


West Grande Prairie County EDI - Language and Thinking Skills



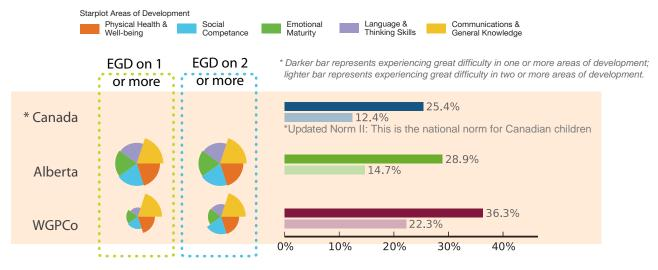
ЕСМар

West Grande Prairie County EDI - Communications and General Knowledge



ЕСМар

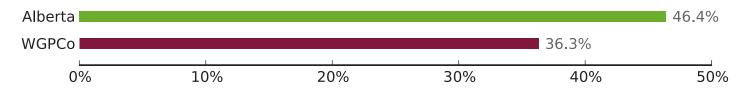
Experiencing great difficulty (EGD) in one or more and two or more areas of development



West Grande Prairie County EDI - Developing Appropriately

Developing appropriately in all areas of development

* Please note: Canadian norm not available.



West Grande Prairie County Socio-economic Status

59

724



59 674

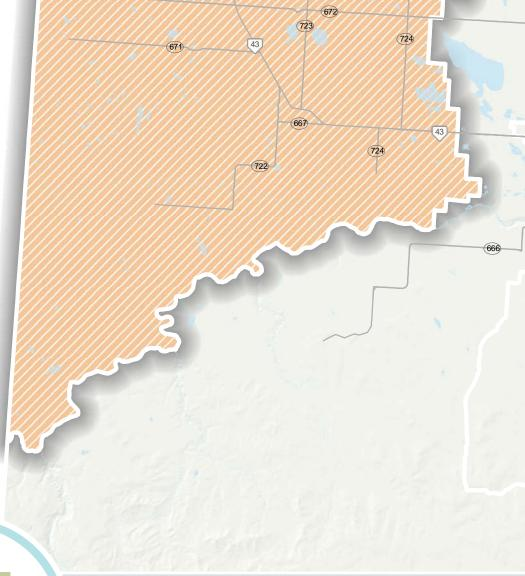
43

668

40

670

(731) 677



Legend

High Medium High Medium Medium Low Low



43

721

For more subcommunity level SEI detail, please see <u>Appendix E</u>. For community level SEI detail, please see Appendix F.

Community resources summary

This is a list of the community resources accessed by the community both within and outside it's boundary as identified by coalitions using an ECMap template. Further research is being done on these resources.

| # of resources | |
|----------------|--|
| mapped | Resource type |
| 20 | Playground |
| 17 | Other ECD parks; recreation; or community centre asset |
| 15 | Spiritual centre |
| 13 | Park or trail |
| 12 | Community hall or community league facility |
| 11 | Other ECD asset |
| 9 | Schools |
| 7 | Recreation centre or community centre |
| 5 | Library |
| 5 | Child- or family-serving agency or organization |
| 4 | Art gallery or museum |
| 4 | Playschool/Preschool |
| 3 | Licensed day care centre |
| 2 | Other ECD religious or spiritual asset |
| 2 | Community health centre or public health centre |
| 1 | Food support |
| 1 | Hospital |
| 1 | Other ECD arts; music and culture asset |
| 132 | Total |

To see the community resource map for this community, please click <u>here</u>. This map can also be found on the report USB stick. Please refer to the README.pdf file on the report USB stick for more information.